

By John Aitken



The National League System have come into effect over the last 40 years but it started with the formation of the Alliance Premier League in 1978/79 season the Northern Premier League, Isthmian Football League and the Southern Football League where the top divisions in the Non-League. The Alliance League later became todays National League and lowered down one level and these became a feeder to the above league.


The Northern Premier League was formed in 1968 from teams from the Cheshire County League: Altrincham, Bangor City, Hyde United, **Macclesfield Town**, **Northwich Victoria**, Runcorn and **Wigan Athletic**, from Lancashire Combination League: Chorley, **Fleetwood**, **Morecambe**, Netherfield (Kendal Town), South Liverpool, from Midland Football League **Gainsborough Trinity**, Goole Town, **Scarborough**, Worksop Town, from North Regional League **Ashington**, **Gateshead**, South Shields and West Midlands (Regional) League **Boston United** and today it takes promoted teams from Northern League, North East Counties, North West Counties League, Midland Football League and United Counties Football League which are its five feeder leagues to this day. Ten of the original members either went on to be or were or are Football League members.

These leagues were dropped one more level down when National League North and South Divisions were formed in 2004 and the League System started placing leagues to feed these leagues with some other minor leagues feeding three or more off them.

<u>Contents</u>

- Page 86 Northern Football League Division One West
- Page 121 Northern Football League Division One Midlands

The symbols are for road and public transport are listed below:



John Aitken The Editor

Premier Division

Page Team

- 4 Ashton United
- 6 Bamber Bridge
- 7 Cleethorpes Town
- 9 FC United of Manchester
- 12 Gainsborough Trinity
- 14 Guiseley
- 16 Hebburn Town
- 18 Hednesford Town
- 21 Hyde United
- 23 Ilkeston Town
- 25 Lancaster Town
- 27 Leek Town
- 29 Morpeth Town
- 31 Prescott Cables
- 33 Rushall Olympic
- 35 Stockbridge Park Steels
- 37 Stockton Town
- 39 Warrington Rylands 1906
- 40 Warrington Town
- 42 Whitby Town
- 45 Widnes
- 46 Workington

Division One East

- 48 Ashington
- 50 Bishop Auckland
- 51 Blyth Spartans
- 54 Blyth Town
- 56 Bradford Park Avenue
- 59 Bridlington Town
- 61 Brighouse Town
- 63 Consett
- 64 Dunston UTS
- 66 Emley
- 67 Garforth Town
- 68 Grimsby Borough
- 69 Hallam
- 71 Heaton Stannington
- 73 Lincoln United
- 75 Matlock Town
- 77 Newton Aycliffe
- 78 North Ferriby
- 81 Ossett United
- 82 Pontefract Collieries
- 84 Redcar Athletic
- 86 Silsden

Division One West

Page Team

- 87 Atherton Collieries
- 89 Avro
- 90 Bootle
- 91 Bury
- 92 Chasetown
- 94 Clitheroe
- 95 Congleton Town
- 97 Darlaston Town 1874
- 98 Kidsgrove Athletic
- 100 Lower Breck
- 101 Mossley
- 102 Nantwich Town
- 105 Newcastle Town
- 106 Runcorn Linnets
- 108 Shifnal Town
- 109 Sporting Khalsa
- 110 Stafford Rangers
- 112 Stalybridge Celtic
- 114 Trafford
- 116 Vauxhall Motors
- 118 Witton Albion
- 119 Wythenshawe Town

Division One Midlands

- 121 AFC Rushden & Diamonds
- 123 Anstey Nomads
- 125 Basford United
- 126 Bedworth Town
- 128 Belper Town
- 130 Boldmere St Michael's
- 131 Bourne Town
- 133 Carlton Town
- 135 Coleshill Town
- 136 Corby Town
- 137 Coventry Sphinx
- 138 Hinkley Leicester Road
- 140 Lichfield City
- 142 Long Eaton United
- 143 Loughborough Students
- 144 Mickleover AFC
- 146 Racing Club Warwick
- 148 Rugby Borough
- 149 Shepshed Dynamo
- 150 St. Neots Town
- 151 Sutton Coldfield Town
- 154 Wellingborough Town



Promotion to National League North Division

Premier Division

The Northern Premier Football League Premier Division is the level below the National League North of which it is the main feeder.

Ashton United

Ground – Hurst Cross Ground Surrey Street, Ashton-under-Lyne, OL6 8DY Telephone – 0161 339 4158 Nickname: The Robins Ground Capacity: 4,500 (250 Seated) Founded: 1878 (as Hurst F.C.) Pitch Size: 100 x 68 yards Undersoil Heating: No Shirt Sponsors: Mischief Kit Manufacturer: Adidas First Kit: Red & White half Shirts, Red Shorts and Red socks Away Kit: Yellow & Black shirts Black shorts Yellow socks Website: www.ashtonunited.co.uk Programme: £2

Driving to the Ground


From the North

h 🌨

Take Junction 30 of the M6 and merge on to the M61 toward and follow the signs for the M62/ M65 and after just over 20 miles, follow signs for M60/ M66/ M62 and merge onto M60.

At Junction 18, take the M60 exit to Oldham/ M67 and then at the roundabout, take the third exit onto the M60 ramp for Manchester Airport/ Oldham/ M67 and drive onto the M60 and at Junction 23, exit and at the T Junction take a left onto Manchester Road/A635 go through one roundabout and then at the next take a left into Scotland Street then at the lights take a right and just after the church take a left into Whiteacre Road and after 200 yards take a left into Curzon Street (9 streets on the Left) then third right into King Street at the newsagents and

continue past Cedar Park on the right and then take a third left into Rowley Street and first right into Surrey Street the ground is on the left parking is in the local streets.





Take Junction 19 of the M6 take the A556 exit to Manchester Airport/ M56 At the roundabout, take the third exit onto Chester Rd/ A556 after four miles at the roundabout, take the third exit onto the M56 ramp to Manchester Airport then merge on to the M60 At junction 23, take the A6140 exit to Ashton-under-Lyne then take a left and then a right into Manchester Road and follow the above directions





National League System

Train to **Ashton under Lyme Railway Station** then turn left and walk up to the lights cross the road into Wimpole Street cross the road and walk up to stop CC and take the **Bee Network 337 bus** to Hurst Cross at the Royal Oak then walk back to Jacobs House Library, then then take right and then sharp left into Andrew Street and the ground is in front of you at the end.

Admission

Adults £12 .00 OAP's, Students & 12 – 15 - £8.00 Children Under 12 £1.00

Where to Drink

The club has an excellent bar at the ground around the train and bus station before you go to the game is the Prince of Orange in Warrington Road, The Ladysmith, The Ash Tree in Wellington Road with the closest to the ground in the Lord Nelson and Royal Oak in Nook Street about five minutes' walk from the ground and after the game there is Andy's fish and chip shop on the Kings Road two minutes from the bus stop.

Bamber Bridge

Ground - Irongate Ground Brownedge Road Bamber Bridge, Preston Lancashire PR5 6UX Telephone - 01772 909690 Capacity: 3,100 (554 Seated) Team Nickname: The Brig Founded: 1974 Pitch Size: 100 x 68 yards Undersoil Heating: No Shirt Sponsors: Jimibox Self Storage Kit Manufacturer: Adidas First Kit: White Shirts Black Shorts and Black Socks Away Kit: Yellow Shirts Red Shorts Red Socks Programme: £2



Tea hut

Driving to the Ground



Follow the M6 to Junction 29 then at the roundabout take the third exit onto the M65 from the North or first exit from the south and take it to the end at the roundabout take the first exit and go straight on at the next roundabout and the next roundabout take the first exit the entrance to the ground is on the right just at the bend just before the houses and go up to the ground.

Public Transport and Walking





16 minutes

Train to **Bamber Bridge Railway Station** then a 16 minutes' walk to the ground when you come out of the station take a sharp left into Carr Street then continue up there its changes to Queensway and follow it up to the end then turn right into Merrygate then left into Brownedge Lane at then after a few hundred yards into Brownedge Road, Irongate is on the first left.



Tea Hut

Admission

Adult: £12.00, Concessions: £8.00, Under 16s: £3.00 Child (Under 12): Free (accompanied by an adult) or £1.00

Where to Drink

Full function suite at the ground all welcome on the Way to the ground there is The White Bull, Pump and Truncheon, Whithy Tree, Brooklyn, Sixty Nine and Beer Box on Station Road or a short pub crawl all have fine range of beers and wines

Cleethorpes Town

Ground - The Myenergi Stadium The Linden Club Clee Road Grimsby DN32 8QL Telephone: 01472 693601 Nickname: The Owls Founded: 1998 Ground Capacity: 1,800 (100 Seated) Ground Opened: 1998 Shirt Sponsors: East Trans & UHF Kit Manufacturer: Hope & Glory First Kit: Blue & Black Shirts Black Shorts and Black Socks Away Kit: Yellow Shirts Blue Shorts Yellow Socks Programme: £2





Driving to the Ground

Take the M180/A180 to Starbucks in Cleethorpes there take a right into Park Road, then go straight on at the mini roundabout and take the second exit at the next roundabout into Carr Lane, at the end take a right into Clee Crescent, at the end with the Primary School in front of you take a right and the ground is on the right after about 50 yards.





Train to **Grimsby Town Railway Station** and walk four minutes to Bethlehem Street then turn left cross the road and from the Old Square take the **Stagecoach East Midlands 6 bus** to Stamford Club and the entrance to the ground is two minutes on the left through the car park.

Admission Price

Adult: £12.00, Concessions: £8.00, Under 16s: £3.00 Child (Under 12): Free (accompanied by an adult)

Where to Drink

The Crow's Nest on Balmoral Road is only 5 mins walk to the ground good and friendly staff or drink at the ground.

FC United of Manchester

Ground - Broadhurst Park, 310 Lightbowne Road, Moston, Manchester, M40 0FJ Telephone -0161 273 8950 Founded – 2005 Nickname – The Rebels Ground Capacity – 4,400 (2,000 Seated) Pitch Size: 100 x 68 yards Undersoil Heating: No Shirt Sponsors: Team View Kit Manufacturer: O'Neil's First Kit: Red Shirts White Shorts and Red Socks Away Kit: Green & Yellow Shirts Dark Green Shorts Green Socks Website: fc-united.com Programme: £2

Ground Guide

The ground was completed in 2015 with first matches played against an International XI and benfica to test out the new facilities at the ground with the first match in National Football League North Division after being promoted as champions of the Northern Premier League

one main stand with 2,000 seats and other standing areas and give the ground a capacity of 4,000



The east end has a large terracing and the stand has conference facilities and other events the other two ends have small terracing that can be expanded in the future if necessary.



Driving to the Ground

North & South

Take Junction 21 of the M60 from the North go straight on at the first roundabout third exit and at the lights take a right cross the bridge and head down Broadway past the Premier Inn and

at the lights turn right into Hollinwood Avenue past Monston Railway Station then take the first right at the roundabout and the ground will be on the left where there is a small parking area



From the South at Junction 21 when you near the end of the slip road take the first left at the lights take the sign for Hollinswood and at the end of the road at the lights take a right which will take you straight into Hollinswood Road and from there at the lights go straight on and then follow the above details.



Public Transport & Walking

19 minutes

Train to **Moston Railway Station** from there turn left out onto of the railway station on to Hollinwood Avenue and at the roundabout take a left into Lighbowne Road and the ground is on the left after about 300 yards

Admission

Adult: £12.00, Concessions: £8.00, Under 16's £3 Under 12 free when accompanied or £1.00

Where to have a Drink

The best pub is the Swan and Cemetery it has a good bar as well as an excellent restaurant and is 12 minutes from the ground and is situated at 406 Manchester Road, Bury. The club have also excellent facilities in the main stand all welcome.

Gainsbourgh Trinity

Ground – The Northolme, off North Street, Gainsborough, Lincolnshire DN21 2QW Telephone: 01427 613295 Football League Members: 1896 - 1912 Capacity: 4,304 (Seats 504) Team Nickname: Trinity or Holy Blues Year Ground Opened: 1873 Pitch Size: 100 x 68 yards Undersoil Heating: No Shirt Sponsors: Brextons Kit Manufacturer: Surridge First Kit: Blue Shirts Blue Shorts and Blue Socks Away Kit: Yellow Shirts Black Shorts Black Socks Website: www.gainsboroughtrinity.com Programme: £2

Ground Guide

The ground has a capacity of 4,350 with the ground having seating for 504 in the main stand with open terracing to each side of it, and the Carlisle Street End has a covered enclosure running the length of the pitch with the North Street end has a full width covered enclosure and the opposite Handel Court End being concrete open terracing and has a good club shop



Driving Directions



The Northolme is situated on the corner of North Street A159 Northolme, Gainsborough to Scunthorpe Road, approximately a third of a mile north of the Town Centre.



Take the A1 to junction 34, take the A614 exit to Bawtry/ Gainsborough/ Robin Hood Airport/ A631 at the roundabout, take the 1st exit onto Bawtry Rd/ A614 when in Bawtry just past the Memorial Ground take a right into Gainsborough Road/ A631 after about 8 miles you will come to a roundabout follow the signs for A631 and go straight on at the next roundabout and at the roundabout after the river bridge take a left into Trinity Street past the ground on the right then take a right into Northolme and there is a Public Car Park on the right 150 yards before the Ground. Don't park in the streets use the car parks as any person parked illegally in the Streets around the Ground will be issued with a ticket from the Police.



Public Transport & Walking

12 minutes

Train to **Gainsborough Central Railway Station** walk across the car park down the steps into Spring Lane walk to the end of this where the road goes left at the Gainsbourgh Theatre turn right down Cross Street and walk to end this will take you out on to Spittal Terrace, then turn right then walk up the road just before the railway bridge turn left at the end just before the bend in the road you will come to the ground.

Admission

Adult: £12.00, Concessions: £8.00, Under 16's £3 Under 12 Free

Where to Drink

The Blues' Club or known as the little blues chapel next to the ground, which welcomes away fans and is featured in the CAMRA Good Beer Guide. The nearest pub is the Plough which is only a few minutes' walk away before going to the ground turn left along North Street, cross over the road and turn right into New Street and the pub can be seen in front of you.

Guiseley

Ground – Nethermoor Park Otley Road Leeds LS20 8BT Telephone - 01943 873223 Capacity: 3,000 (Seats 500) Team Nickname: The Lions Year Ground Opened: 1909 Pitch Size: 100 x 68 m Undersoil Heating: No Shirt Sponsors: AGF & Mc Lamon Electrical Contractors Kit Manufacturer: Macron First Kit: White Shirts Black Shorts & Black Socks Away Kit: Yellow Shirts Purple Shorts Purple Socks Website: www.GuisleyFc.com Programme: £3



Ground Guide

The ground has a capacity of 3,000 with the ground having seating for 500 in the main stand and the Cricket ground End have a small enclosure the rest of the ground is open terracing and has a good club shop for goodies.



Driving Directions

From the North/West



Take the M6 to Junction, at junction 36 then take the A590 exit to Skipton/ Kirkby Lonsdale/ A65/ Barrow then at the roundabout take the first exit onto the A590 then at the next roundabout take the second exit on to the A65 and at the third roundabout take the first exit for Leeds A65 and at the fifth roundabout take the second exit signposted Leeds/ Bradford A65 the ground is three miles down on the left just as you enter the town

From South and East

From North/East



Take the M1 to Junction 43 on to the M621 towards Leeds City Centre. Continue on M621 to Junction 2, at the roundabout follow Headingly Stadium signs then at the next roundabout take the fourth exit into Wellington Road Take the exit toward A65/ Ilkley/ Airport, then first left into Kirklands Road just past Fridays restaurant towards Ilkley then keep on the road to Guiseley the ground is on the right just past the White Cross Hotel on the right



Take the A1M, leave at A59, towards Harrogate, then A658 signed Leeds Bradford Airport, then at Pool turn right onto A659 Otley continue towards Bradford/ Leeds, to Harry Ramsden roundabout then take the sign for A65 Leeds and the ground quarter of a mile on left.

Public Transport



Train to **Guiseley Railway Station** on alighting from train exit into station car park and walk diagonally across it towards the path between hedges that leads to a terrace of stone-built houses, walk to the end of the terrace and turn right into Otley Road, continue on for 200 yards and Nethermoor is on the right

Admission

Adult: £12.00, Concessions: £8.00, Under 18's £4 Under 12 Free if accompied with a adult or £1.00

Where to Drink

The football and the Cricket Club share a Social Club and all are welcome or you can choose Coopers at 6 Otley Street which is 400 yards from the ground instead of turning right for the ground turn left and walk to the bottom of Otley Road it not only sells wines but also does good food as well.

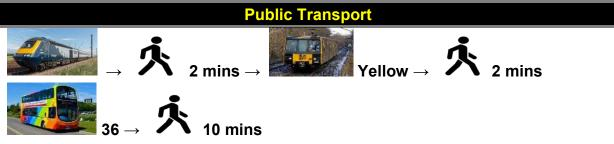
Hebburn Town

Ground - North Drive Victoria Road West Hebburn NE31 1UN Telephone: 0191 4835101 Nickname: The hornets Founded: 1912 (Reyrolles Fc) Ground Capacity: 2000 (200Seated) Ground Opened: 1919 Shirt Sponsors: Chase Homes Kit Manufacturer: Macron First Kit: Yellow and Black Shirts Black Shorts and Black Socks Away Kit: Blue Shirts Black Shorts and Black Socks Website: hebburntownfc.com Programme: £2


Driving to the Ground

From the south take the A1 and near Newcastle follow the signs for Gatehead (A194) and at the White Mare interchange roundabout take the second exit onto Lean Lane and take the first exit at the next roundabout and at the fire station lights turn right and the ground is on the left after 600yards with parking either in North Drive or South Drive





Train **Newcastle Railway Station** then the Metro to **Jarrow Metro Stop** walk over to Stage D bus stop and take the **Go North East 36 bus** to Hebburn College then walk back turn right into Victoria Road West with the ground which is on the left after 10 mins.





Train **Newcastle Railway Station** then the **Yellow Metro** for South Shields to **Hebburn Metro Stop** walk the stairs and turn right into Station Road, then at the crossroads turn right at the conservative club with the ground on the right after about ten minutes

Admission Price

Adult: £12.00, Concessions: £8.00, Under 16's £3 Under 12 Free

Where to Drink

I prefer the Wadles bar in Albert Street in Hebburn and its three hundred yards from Hebburn Metro Station.

Hednesford Town

Ground - Keys Park, Keys Park Road, Hednesford, WS12 2DZ Telephone: 01543 422870 Capacity: 6,039 (Seated 1,011) Founded: 1880 Team Nickname: The Pitmen Year Ground Opened: 1995 Shirt Sponsors: ZZ00MM Kit Manufacturer: Fused Sports First Team Colours: White Shirts, Black Shorts, Black Socks Second Team Colours: All Red Shirts, Shorts, Socks

Programme: £3

Ground Guide

The club moved to Keys Park in 1995, after leaving their former Cross Keys ground, where they had been playing since 1903. The purpose-built Keys Park has on one side of the stadium is the Main Stand and this single tiered stand, is raised above pitch level and has 710 seats and roughly is half the length of the pitch in size, straddling the halfway line. There are small portions of open terrace to either side and at the back of the stand are some hospitality areas.



National League System

Behind one goal at the Hednesford End is a small covered seated stand, which has a capacity of 300. Although situated directly behind the goal it doesn't extend to the full width of the end, having open terracing to one side towards the Main Stand.



The Old Ground now under Keys Avenue

The other two sides of the ground are similar sized terraces. When first built they were open to the elements by have since had roofs erected over them. There is also a small club shop, located at one corner within the ground (in-between the Main Stand and Hednesford End), that offers a good selection of programmes from local clubs.



If segregation is in force then up to 900 away fans are mostly housed in the Hednesford End which has a mixture of covered seating and open terrace and in addition open terrace to one side of the Main Stand is also allocated.

Driving to the Ground



Take the M6 to junction 11 take the A460 exit to M6 Toll/ Cannock from the North take the first exit from the south take the Third Exit and follow the A460 through to the seventh roundabout at the Texaco Station take the third exit onto Hemlock Way and after 800 yards take the second exit at the roundabout into Keys Parks Road and go up the hill and at the next roundabout take the third exit which takes you straight to the ground and there is plenty of parking round the ground.



Train to **Hednesford Rail Station** then turn left and at the roundabout turn left into Railway View and at the bus stop beside Little Chimps take the **Chaserider 62 bus** to Kingsmead School then walk back and turn left into Hill Street on the way down nip into the Cross Keys bar, then walk down to the keys roundabout take a left and then cross the road and take a right into Pitman Avenue the ground is at the bottom of the road



Cross Keys Hotel Public House

Admission

Adult: £12.00, Concessions: £8.00, Under 16's £3 Under 12 Free

Where to Drink

There are two bars inside the stadium, which are located upstairs above the Main Stand, which welcome away fans. Normally only one of these is open to fans on match days. However, if segregation is in force then both bars are open.

Otherwise there is the Cross Keys Hotel which is about ten minutes' walk away at 42 Hill Street. This pub is listed in the CAMRA Good Beer Guide and has up to eight real ales on tap the connection to the Club goes further as the former Cross Keys football ground was locate at the rear of the premises and was the pub you went to before the match at the old ground.



Ground – Ewen Fields, Walker Lane Hyde SK14 5PL Telephone: 0161 367 7273 Capacity: 4,250 (Seats 530) Team Nickname: Tigers Year Ground Opened: 1885 (Bankfield Fields FC) Founded – 1919 Pitch Size: 100 x 70 yards Undersoil Heating: No Shirt Sponsors: Project Solar Kit Manufacturer: Jopa First Kit: Red Shirts Black Shorts and Black Socks Away Kit: Yellow Blue Shirts Black Shorts and Black Socks Website: www.hydeunited.co.uk Programme: £2

Ground Guide

The ground has a capacity of 4,073 with 530 seats the small Main Stand at one side of the pitch is modern and has no supporting pillars and runs for around a third of the length of the pitch, sitting astride the half way line and mounted on the back wall of the stand is a small electric scoreboard.

On one side of the Main Stand is a small old covered terrace, affectionately known as the Scratching Shed, whilst the other side is unused. Opposite is another new looking stand called the Leigh Street Stand, this small covered terrace runs almost the full length of the pitch and is where the team dugouts are located. At one end is the Walker Lane End, which is another small covered terrace. Opposite is the intriguingly named Tinkers Passage End.



Main Stand and Scratching Shed

National League System

Driving to the Ground



Travel down the M6 to Junction 30 exit onto M61 toward Manchester/ Bolton/ Leeds/ Blackburn/ M62/ M65 Keep left at the fork, follow signs for M60/M66/M62/Ring Road N/Ring Road E/Bury/Leeds and merge onto M60 At junction 18, take the M60 exit to Oldham/M67 and at the roundabout, take the 3rd exit onto the M60 ramp to Ring Road (E & S)/ Manchester/ Airport/ Oldham/ M67 then merge onto M60 then Leave at Junction 24 and take the M67 towards Denton/Hyde/Sheffield. Leave the M67 at Junction 3 and at the traffic lights at the top of the sliproad then turn right towards Hyde Town Centre.

At the second set of traffic lights turn left onto Mottram Road. Pass a Morrisons store on your left and at the first set of lights turn right onto Lumn Road. At the top of the road there is a T-junction where you turn left onto Walker Lane. The entrance to the ground is down on the left just past Hyde Leisure Pool. There is a car park available at the ground which is free. Additionally there is parking available at the Leisure Pool, which costs £4 per car. A resident only parking scheme operates in the vicinity of the ground so park at the ground or Leisure Centre

North West



Travel down the M1/A1to Junction 42 take the M62 to Manchester & Bradford then at junction 20, take the A627 (M) exit to Rochdale/Oldham, at the roundabout, and take the 1st exit onto A627 (M) heading to Oldham and Continue onto Broadway/A663. After two miles slight left to merge onto M60 toward Ring Rd (E & S)/Ashton-u-Lyne/ Sheffield/ Manchester Airport/ M67/M56 then at junction 24, take the A57/M67 exit to Denton/Hyde/Sheffield Leave the M67 at Junction 3 and at the traffic lights at the top of the sliproad then turn right towards Hyde Town Centre.



Tinkers Passage End

At the second set of traffic lights turn left onto Mottram Road. Pass a Morrisons store on your left and at the first set of lights turn right onto Lumn Road. At the top of the road there is a T-junction where you turn left onto Walker Lane. The entrance to the ground is down on the left

just past Hyde Leisure Pool. There is a car park available at the ground which is free. Additionally, there is parking available at the Leisure Pool, which costs £4 per car. A resident only parking scheme operates in the vicinity of the ground so park at the ground or at the Leisure Centre.



Take the M6 to junction to junction 19 take the A556 exit to Manchester/ Airport/ M56 then at the roundabout, take the 3rd exit onto Chester Rd/A556 than at the next roundabout, take the 3rd exit onto the M56 ramp to Manchester/ Airport then Merge onto M56 and after seven miles Merge on to the M60 to Junction 24 and follow the directions above

Public Transport

X 11 minutes

Train to **Newton for Hyde Railway Station** you need to cross under the tracks and walk down Castle Street to the main road (Commercial Brow/ Halton Street). Turn left and walk over the motorway bridge (you will be able to see the floodlights ahead of you) and down the hill until you get to the traffic lights. Turn left onto Mottram Road and then first right onto Grange Road North, first right again leads you into Miles Street and the entrance to the football ground is at the end of the street, it's a 10 minutes' walk from the station.

Admission

Adults £12, Over 65's £8, Under 16's £3 Under 11 Free if accompyed with adult or £1.00

Where to Drink

While there is a social Club at the ground its best for away and neutrals do a five minutes' walk away from the ground to the Gardeners Arms pub on Lumn Road. A little further away on Mottram Road is the Sportsman Inn.

Near to the railway station on Commercial Brow is the Railway Inn as well as the Old Town Inn on Mottram Road which is 6 minutes from the ground.

Ilkeston Town

Ground – New Manor Ground, Ainsworth Road, Ilkeston DE7 8JF Telephone: 0115 944 4428 Nickname(s) – Town, Robins Founded - 1894 (Ilkeston Town) Reformed from Ilkeston FC (2017) Ground Capacity - 3,130 (400 Seated) County Football Association: Derbyshire Football Association Pitch Size: 100 x 69 yards Shirt Sponsors: Microlise Kit Manufacturer: Uhlsport First Kit: Red and White Shirts Red Shorts and Red Socks

Away Kit: All Navy-Blue Shirts Shorts Socks Website: www.ilkestonfc.co.uk Programme: £2.00

Driving to the Ground



Take the M6 to Junction 30, then exit onto M61 towards Leeds M62 & M65 then drive for around twenty miles then keep right at the fork, follow signs for M60/ M62/ M6 and merge onto the M60 then continue onto the M62 to Junction 1A then merge onto the A1.



Continue down the A1 till Junction 26 then take the sign for A610 towards Nottingham and at the roundabout take the take the third exit onto A610 towards Ilkeston & Eastwood then at the roundabout, take the first exit onto Gin Close Way (A6096) and go straight on at the first roundabout then take the first right into Newton Lane which is signposted Cotmanhay and the ground is on the left as you enter the town and there is spaces in the car park.





Take the A1 till Junction 26 then take the sign for A610 toward Nottingham and at the roundabout take the take the third exit onto A610 and follow the above directions



Take the A1 till Junction 26 then take the sign for A610 exit toward Nottingham and at the roundabout take the take the first exit onto A610 and follow the above directions

South West

South East

North East



Take the M5 to and merge onto the M42 near Birmingham then at junction 7A, exit onto M6 towards M1 & Coventry, then at junction 2, take the M69/A46 exit to M1 North and Coventry (E) and keep on the left and follow the signs for M69/ M1 (N) and merge onto M69. Take the A1 till Junction 26 then take the A610 exit toward Nottingham and at the roundabout take the take the first exit onto A610 and follow the above directions

Public Transport and Walking



 \rightarrow 10 mins

Take the trains to **Ilkeston Railway Station** walk up to the roundabout and turn left into Millership Way then cross the Railway and Canal Bridges and then take the path on the left which will take you down to the canal take a left after crossing the canal and follow it to the next bridge follow the path right and the ground is 50 yards on the right.

Admission

Adults £12 OAP's/Students £8 Under 16's £2 Under 11 Free

Where to Drink

The Kings Head, Queens Council and Three Horses in Ilkeston are the cheapest in the town

_ancaster City

Ground - Giant Axe West Road Lancaster Lancashire LA1 5PE Telephone - 01524 382238 Founded: 1910 (Lancaster Town) Ground Capacity: 3,515 (510 Seated) Nickname: City or Dolly Blues Shirt Sponsors: Access Plant It & Douglas Homes Books Kit Manufacturer: Fused Sport

First Kit: Royal Blue & White Shirts, Royal Blue Shorts and White Socks Away Kit: Pink Shirts Pink Shorts Pink Socks Website: www.lancastercityfootballclub.com Programme: £2



Driving to the Ground



Leave the M6 at junction 33 and at the roundabout take the second exit and follow the A6 into the centre of Lancaster. Stay in the left-hand lane following the one-way system stay and turn left at Waterstones bookshop in Meeting House Lane.

Continue on this road until you pass the railway station on the right, continue over the railway bridge then turn first right into Station and follow this road round a left-hand bend, down the hill and ground is on the right-hand side after about 100 yards where there is ample parking for cars.



National League System





 \rightarrow 10 mins

Train to **Lancaster Railway Station** from the station via the door on Platform 3. Turn right and follow the road round to the left and down the hill until you arrive at Giant Axe (about 100 yards on the right) and walk through the car park to the ground.

Admission

Adult: £12.00, Concessions: £8.00 Student £5.00 Under 16s: £3.00 Child (Under 12): Free (accompanied by an adult)

Where to Drink

Within 400 yards there are the Golden Lion on Moor Lane, Pendle Witch 92 Penny Street and Toll House, Wagons and Horses at 27 St Georges Quay which is the closest to the ground but there is also Waterwitch on Adcliffe Road, White Cross and the Station on Quarry Road.



Ground - Harrison Park Macclesfield Road Leek ST13 8LD Telephone - 01538 399278 Nickname: The Blues Founded: 1946 (Leek Lowe Hamil FC) Ground Capacity: 2,500 (300 Seated) Ground Opened: 1948 Shirt Sponsors: Ball Kit Manufacturer: Macron First Kit: All Blue Shirts Shorts and Socks Away Kit: All Green Shirts Shorts Socks Programme: £2



National League System

Driving to the Ground



Take the M6 to Junction 18 Northwich/ Chester/ Middlewich/ Holmes Chapel and then at the roundabout take the first exit onto the A54 and just as you approach Holmes Chapel take a right for Congleton/ A54 then continue on this road for just over 6 miles when you reach the roundabout in Congleton take the first exit and at the next take the third exit into West Street then fourth Left into Antrobus Street and at the end take a left into Mill Street and then at the roundabout take the third exit onto Mountbatten Way/A54 and go through one roundabout past the railway station and at the crossroads with Holy Trinity Church in front of you take a left. Continue down this road till the end of the road then take a right on to the A523 the ground is on the right just past the White Lion Pub.

For hot food, try The White Lion next to Harrison Park (if you eat there, you can also park for free). There are also delicious pies, burgers, hot dogs and traditional Staffordshire oatcakes available in the ground.



Main Stand



Take the M6 to Junction 15 then at the roundabout take the second exit onto the A500 then just over four miles Take the A53 ramp to Leek/ City Centre (Hanley)/ Newcastle-Under-Lyme then at the fourth exit on the roundabout take the A53 and go straight on at the next two roundabouts. When you reach Leek town centre take a left into St Edwards Road and then third left into Mill Street and go through one roundabout and the ground is on the left.

Public Transport and Walking



Train to **Stoke on Trent Railway Station** then take a left walk to the of lane then turn left and from Post Office take the **D&G 9 bus** to Hanley Bus Station then from Stand C take the **D&G 14 bus** to Duke Street then walk up to the Green Dragon Pub turn left into Church Street, keep on the road go straight on at the roundabout and the ground is on the left.









From the North take the train to **Macclesfield Railway Station** then up to the end of the car park take a left into Sunderland Street, then at the cross take a right into Pickford Street and at the bus station go to bay 5 and take the **Aimees 109 bus** to the Garden Centre on Macclesfield Road and cross the road and the ground is three minutes on the right.

Admission

Adult: £12.00, Concessions: £8.00, Under 16s: £3.00 Child (Under 12): Free (accompanied by an adult)

Where to Drink

The Green Dragon on Macclesfield Road or have a drink at clubhouse both serve good food and beer and are very reasonable

Morpeth Town

Ground - Craik Park Morpeth Common Morpeth NE61 2YX Tel: 07425135301 Nickname: The Highwaymen Founded: 1956 Ground Capacity: 2,000 (200 Seated) Ground Opened: 1957 Shirt Sponsors: H Jarius & Gee Dee Kit Manufacturer: Macron First Kit: Yellow and Black Shirts Black Shorts and Black Socks Away Kit: Blue Shirts White Shorts and Blue Socks Website: www.morpethtownfc.com Programme: £2



Driving to the Ground



From the North take the A1 to Morpeth then at the roundabout take the third exit go straight on at the next then first left to the Plough Inn in Milford there take a left then first right after crossing the A1 and Craig Park in on the left then go up the lane top the ground.

North

From the North take the A1 to Morpeth then take the A197 and follow to the Golf club and then take a left for Belesey B6524 then just before the bridge under the A1 take a right and the ground is on the right after 100 yards



Public Transport



Train to **Morpeth Railway Station** from the walk out of the main entrance and turn right into Shields Road and walk up to the end of the road and take a left into Backwell Street and at the bend I then take the road beside St James the Great Church take a right into the park and walk across to Craig Park this way it is a mile walk taking the path beside the Golf Course



Train to **Morpeth Railway Station** from the walk out of the main entrance and turn right and walk to the top of Shields Road and turn left and then take the **Arriva X15** bus to the Chemical Works then walk back and take a left up High House Road and the ground is on the right.

Admission Price

Adult: £12.00, Concessions £8.00 12 to 16s: £3.00 Child (Under 12): Free (accompanied by an adult) or £1.00

Where to Drink

The Sun Inn in High Church Street, The Black Bull in Bridge Street, Joiners Arms in Wansbeck Street and Tap and Spile in Manchester Street along with club bars are the best for neutrals. The alternative is St Marys Inn on St Marys Lane.

Prescot Cables

Ground - Valerie Park Eaton Street Prescott, L34 6ND Telephone 01514300507 Nickname: The Tigers Founded: 1884 Ground Capacity: 3,200 (1,000 Seated) Ground Opened: 1884 Shirt Sponsors: Mermaid Kit Manufacturer: Hope & Glory First Kit: Gold Shirts Black Shorts and Gold Socks Away Kit: All Blue Shirts Shorts Socks Programme: £2

Driving to the Ground



Leave the M6 at junction 26 to join the M58 towards Skelmersdale. Go to the end of this motorway and bear left onto the M57. Leave the M57 at junction 2 taking the A57 exit to Prescott.

National League System

Continue along the A57 Liverpool Road/ High Street, pass Stanley Crescent on your left and then take the next left into Hope Street (the Hope and Anchor pub will be set just out of view on the corner). The ground will be in sight at bottom of the road, parking is on the narrow streets around the ground.





Train to **Rainhill Railway Station** then walk over to Stop A and take the Arriva in Merseyside 10 A to Church Street/High street at the Playhouse then walk back and turn left into Hope Street and the ground is in front of you at the top of the road.





Train to **Whiston Railway Station** then walk over and either take the bridge to the path or take the path out onto Pennington Lane and walk up to the end of the road and then take a

left into Dragon lane and at the pub down a left and then right into Carrs lane and take the **Arriva in Merseyside 61 bus** to Atherton Street/High Street then walk back and take a right into Hope Street and the ground is front of you.

Admission

Adult: £12.00, Concessions: £8.00, Under 16s: £5.00 Child (Under 12): Free (accompanied by an adult) or £1.00

Where to Drink

Royal Oak, Hare & Hounds, the Fusilier (on the right) and finally the Hope & Anchor are on the walking route from the bus stop so a crawl to the ground and then the club have their own bar.

Rushall Olympic

Ground – Dales Lane, Daw Ends Lane Rushall Walsall WS4 1LJ Telephone - 01922 641021 Founded: 1893 Capacity: 4,500 (500 Seated) Team Nickname: The Pics Ground Opened: 1900 Shirt Sponsors: Sitescapes & Reliant Solutions Kit Manufacturer: Fused Sports First Kit: Orange Shirt, Black Shorts Black Socks Away Kit: All Navy-Blue Shirts Shorts & Socks Website: www.RushallOlympicfc.co.uk Programme: £3



Ground Guide

The Stands split the halfway line with a capacity of 500 at the canal end and there is a small enclosure at the Railway End and a new covered enclosure at the Dales End with the car park end still uncovered

Driving to the Ground



Take the M6 to junction 10 from the North its first exit from the South its third exit for Walsall Manor Hospital after mile continue straight on at the Shopping Centre and after 700 yards take a left (Signposted Lichfield A461) and at the next roundabout take the first left into Lichfield Street and continue to lights at McDonalds on the right and take a right into Daw Ends Lane and continue to the top of the hill and just over the canal bridge take a right just after the White House and the lane runs up to the ground.





2 minutes

Train to **Wolverhampton Railway Station** then walk across the road then turn left down and from Stance G, Wolverhampton Bus Station then take the **National Express Midlands 9 bus** from to Ladypool Lane cross the road and take the **National Express Midlands 997 bus** to the Royal Oak then cross the road and walk down Dales Lane to the ground.



Alternative is train to **Walsall Railway Station** through the lane to the Bus station and there take the **National Express Midlands 10 bus** to Westminster Road in Rushall then walk back and before McDonalds take a left into Daws Lane and when you get to Royal Oak cross the road and walk down the lane to the ground.



Main Stands

Admission

Adults £12 OAP's/Students £8 Under 16's £3 Under 12 £2

Where to Drink

About 5 mins away from the ground is the Boathouse or Manor House on Park Road excellent drinks as well at the club.

Stocksbridge Park Steels

Ground - Look Local Stadium Bracken Moor Lane Stocksbridge S36 2AN Telephone - 0114 2888305 Nickname: The Steels Founded: 1986 Ground Capacity: 3,500 (450 Seated) Ground Opened: 1900 (Stockbridge Athletic FC) Pitch Size: 100 x 68 yards Shirt Sponsors: Gen Fab Kit Manufacturer: Umbro First Kit: Yellow & Blue Shirts Blue Shorts and socks Away Kit: Al Red Shirts Shorts and Socks Website: stocksbridgeparksteelsfc.com Programme: £2



Driving to the Ground



Travel down the M6 to Junction 30 exit onto M61 toward Manchester/ Bolton/ Leeds/ Blackburn/ M62/ M65 Keep left at the fork, follow signs for M60 and merge onto M60 At junction 18, take the M60 exit to Oldham/M67 and at the roundabout, take the 3rd exit onto the M60 ramp to Ring Road (E & S)/ Manchester/ Airport/ Oldham/ M67 then merge onto M60 then Leave at Junction 24 and take the M67 towards Denton/ Hyde/ Sheffield.



Merge onto the M67 and at the roundabout five miles later take the second exit onto Hyde Road/A57 after a just over a mile follow the road into Market Street/ A628 after crossing the Yorkshire Moors at the roundabout take the third exit onto the A616 and just past take a right into Manchester Road/B6088, then after a mile just before the Coop take a right into Hole

House Lane and follow the road left as it divides after about a hundred yards up the hill the road changes its name to Victoria Road and the ground is on your left

North East/South East/ South West

Exit the M1 at junction 36 or 35a onto the A616. Turn off on to A6102 towards Deepcar, go under Railway Bridge and turn right at the traffic lights on to B6088. Follow the B6088 to Stocksbridge. When approaching Stocksbridge turn left before the New Inn and continue up the hill about 500 yards the ground is on your left.



Train to **Sheffield Railway Station** then walk out cross the A61 at the lights then take a left at the Howard bar cross the road and from Stop SS2 on Paternoster Row take the **Stagecoach Yorkshire 57 bus** to Bracken Moor Lane just next to the ground.

Admission

Adult: £8.00, Concessions: £6.00, Under 16s: £2.00 Child (Under 12): Free (accompanied by an adult) or £1.00

Where to Drink

£2.00

Stockton Town

Ground – Bishopton Road West, Stockton on Tees TS19 0QD Telephone: 01642 604915 Nickname: The Anchors Founded: 1979 Ground Capacity: 1,800 (200 Seated) Ground Opened: 2008 Pitch Size: 100 x 68 yards Undersoil Heating: No Shirt Sponsors: Map Group Kit Manufacturer: Macron First Kit: Yellow Shirts Royal Blue Shorts and socks Away Kit: Black & Red Squares Shirts Black Shorts Black Socks Website: stocktontownfc.com Programme: £2

Driving to the Ground



Take the A19 to Middlesbrough and then join the A66 at Whinney Junction and after a few miles take the A135 junction for Stockton West and Yarn and at the roundabout take the

third exit onto the A1027 and at the lights beside Ropers Store take a left into Hartburn Avenue and follow it to you get to the crossroads in Stockton on Tees with Sainsbury in front of you there turn left and the ground is 100 yards on the left use the school car park







Train to **Stockton Railway Station** then walk to the top of the main entrance and cross the road and at Bedford Road take the **Stagecoach North East 59 Bus** to Millfield View then walk back and take the first left into Mosleston Road and then take the path on the left to Bishopton Road West turn right and walk up to the ground.



Admission Price

Adult: £10.00,

National League System

Concessions £8.00 Under 16s: £4.00 Child (Under 12): Free (accompanied by an adult) or £1.00



Ground - Rylands Recreation Club Gorsey Lane Warrington WA2 7RZ Telephone - 01606 43008 Nickname: The blues Founded: 1906 Ground Capacity: 4,800 (600 Seated) Ground Opened: 1909 Pitch Size: 100 x 68 yards Undersoil Heating: No Shirt Sponsors: Barrow Electrical Kit Manufacturer: Joma First Kit: Blue Shirts Blue Shorts and Blue Socks Away Kit: Red Shirts Red Shorts Red & White Socks Website: warringtonrylands1906fc.com Programme: £2




Driving to the Ground



Take junction 22 on the M6 from the north take the third exit at the roundabout and first exit from the south and take the A49 go on through three roundabout and at the lights at Warrington

2025/26

and Vale Royal College take the left fork into Long Lane and at the Blackburn Arms take a right into Hallefield Road and at eh roundabout take the first exit into North Street and then take the second right onto Gorsey Lane and then first left with the ground 20 yards on the right



Train to **Warrington Central Railway Station**, leave the main and walk over to Stance 12 of the bus interchange and take the **Network Warrington 21 Pops bus** going to Woolston and alight at the cemetery on Padget Lane walk on into Gorsey Lane and the entrance to the ground is second on the right after the bridge and walk down to the ground which will be in front of you.



Admission

Adults £12 Over 65's/Students £8 Under 16's £4 Under 12 free

Where to drink

The local Orford Hotel is a nice place to drink and is the only pub in the area or get some drink out of the local spar shop on North Street.



Ground - Cantilever Park Common Lane Latchford Warrington WA4 2RS **Telephone** - 01925 653044 **Capacity:** 3,500 (200 Seated) **Team Nickname:** The Wire **Founded**: 1949 (Stockton Heath Albion) Pitch Size: 100 x 68 yards Undersoil Heating: No Shirt Sponsors: Novelis Kit Manufacturer: Cappelli First Kit: Yellow Shirts Blue Shorts and Blue Socks Away Kit: Crimson & Blue Squares Shirts, Blue Shorts and Blue & White Socks Website: www.warringtontownfc.co.uk Programme: £2



Driving to the Ground



Take the M6 to Junction 22 and at the roundabout take the third exit onto the A49 and at the fourth roundabout take the third exit into Mersey Street and at the second roundabout take the second exit into Knutsford Road and at Razor barbers take the right fork and follow it into Wash Lane and after the railway bridge follow it straight on by taking a right and you will see the ground beside the church in front of you with parking at the back of the stand.



Leave the M6 at junction 20, at the roundabout take the first exit and at the next roundabout take the second exit and follow A50 to Warrington along Knutsford Road and turn left immediately after crossing the Mersey ship Canal into Station Road Drive parallel to Ship Canal and take the second left as main road bends at the railway bridge turn left into Wash Lane and the ground is in front of you parking is behind the main stand.





From **Warrington Central Railway Station** leave the main and walk over to Stance 12 of the bus interchange and from Stand 12 take the **Warrington Own 11 bus** to Pearson Lane and walk back and the ground is front of you at the bottom of the lane.

Admission

Adult: £12.00, Concessions: £8.00, Under 16s: £1.00 Child (Under 12): Free (accompanied by an adult)

Where to Drink

The Social Club has a very good bar or you can try the Cheshire Cheese at 654 Knutsford Road or just across from the Station is the Pattern Arms Hotel in Parker Street.

Whitby Town

Ground - Turnbull Ground, Upgang Lane, Whitby, YO21 3HZ Telephone - 01947-603139 Capacity: 3,500 (400 Seated) Team Nickname: The Blues or Seasiders Founded: 1880 (Streaneshalch AFC) Pitch Size: 100 x 68 yards Shirt Sponsors: The Hart Inn Kit Manufacturer: Errea First Kit: Blue with white band Shirts Blue Shorts and Blue Socks Away Kit: White with blue band Shirts White Shorts and White Socks Website: www. whitbytownfc.ktckts.com Programme: £2



Driving to the Ground

From the South



Take the A1 to Tadcaster at Junction 44 and head on to York and take the bypass around the town and at the Stockton Forest Roundabout take the third exit onto the A64 and after 15 ½ mile take the exit for Whitby/ Pickering/ Malton and at the roundabout take the first exit then follow the road across the North Yorkshire Moors. Go through Pickering and Sleights and at the roundabout take the third exit and after four hundred yards take a left onto the B1460 then after a mile turn left into Love Lane (past the rugby pitches on your right) then at the mini roundabout take third exit onto the A174. Follow this road for about 1 mile and the ground is on your left after the new houses.

From the North West /East



Take the A66 to Scotch Corner then take the first exit onto the A1and Continue onto A1 (M) (signs for Darlington/ Newcastle/ Airport) and after just under three miles take a slight left onto A66 (M) From East take the A1 and then follow the signs(signs for Darlington/ Teesside/ Airport) and from both West and East, then at the roundabout take the first exit onto the A66 then go straight on at four roundabouts and at the fifth take the second exit onto the A66, just after Middlesbrough and take the fourth exit onto the A171.

Down this road you go straight on at seven roundabouts to just past the reservoir then take a left onto what called the High Street on the Moors then at the T Junction take a right onto the A174, follow this road through East Row and Raithwaite into Whitby and follow this road for about 1 mile and the ground is on your left after the new houses.



From the South take the train to **Scarborough Railway Station** then walk to the bus stop and get the **Arriva North East X94 bus** to Whitby Bus Station and then take the **Arriva X4 bus** from Platform 2 to Blenheim Place and then walk 3 minutes to the ground which is on the right before the Cricket Ground.





From the North take the train to **Redcar Railway Station** then go out of the main entrance turn then left into Station Road and at the Northern Porker turn right into Queen Street and at the clock Tower stop and take the **Arriva North East X4 bus** to The Parade then walk straight into Upgang Road and the ground is on the left after about 4 mins just past the cricket ground and take a left up the lane to the ground.

Admission

Adults £12 OAP's/Students £8 Under 16's £4 Under 12 Free

Where to Drink

The club have a nice bar for neutrals and they is two nice pubs in the area Metropole in Argyle Road and the White house Hotel in Upgang Road both are no more than five minutes from the ground although there are over 40 pubs in Whitby town centre.

Widnes

Ground - Halton Stadium Lower House Lane Widnes WA8 7DZ Telephone: 0151 495 2250 Nickname: The North Founded: 2003 (Dragons FC) Ground Capacity: 13,500 (All Seated) Ground Opened: 1895 Shirt Sponsors: Kit Manufacturer: First Kit: Shirts Shorts and socks Away Kit: shirts shorts socks Website: fc.com **Programme: £2**



Driving to the Ground

Take the M56 to Junction 11 from north and south then take the first exit at the roundabout and take the A56 and go straight on at two roundabouts then at the next take the first exit at the next onto the A533 and stay in the right lane and cross the Mersey gate bridge then take the Widnes slip Road and then take a right and at the next roundabout take the third exit and first exit at the next go straight on at the next roundabout and the ground is on the right after 200 yards.



Public Transport/Walking



Train to Warrington Bank Quay Railway Station then come out of the main entrance and walk up Parker Street then turn right and walk down to the town hall Stop AD and take the Arriva in the North West 110 bus and alight at Milton Road at the college and walk down to the Cricketers Arms at the lights and then take a right the ground is on the right after about 30 yards.

Admission Price

Adults £10 Over 65's/Students £5 Under 16's £2 Under 12 Free

National League System

Where to Drink

The closest pub to the ground which is 10 minutes' walk in the Grapes in Widnes Road good pint and food

Workington

Ground - Borough Park Rugby Lane, Workington Cumbria CA14 2DT Telephone - 01900 602871 Capacity: 3,000 (200 Seated) Team Nickname: The Reds Founded: 1921 Pitch Size: 100 x 68 yards Football League Member: 1951 - 1977 Shirt Sponsors: Cloud Competitions Kit Manufacturer: Puma First Kit: Red Shirts White Shorts and Socks Away Kit: All Sky-Blue Shirts Shorts Socks Website: workingtonfc.com Programme: £2

Ground Guide

The ground has a capacity of 2, 500 with a stand for 500 opposite is the enclosure and at the New Bridge End is and L shaped enclosure only three sides of the ground are used



Driving to the Ground



Take the M6 to Junction 40 then take the signs for the A66 & Workington which at the roundabout is fourth exit at the roundabout from the north or first exit from the South. Drive

straight into town go straight on at six roundabouts then at the traffic lights at bottom of hill (HSBC opposite); turn left into Washington Street towards town centre. Approach traffic lights in centre lane with the Washington Central Hotel on your right and turn right into Jane Street.




Continue on this road which becomes Oxford Street, passing over a mini roundabout, a pedestrian crossing and a further set of traffic lights. You will come to the Railway Station, carry on through the junction and bear right into Falcon Street which at the bend becomes Church Street, passing the Derwent Park Stadium (Rugby League/speedway), then left at the roundabout and Borough Park is just on the right.

If the town is busy then at HSBC turn right along Hall Brow across the bridge over the Derwent and then at the roundabout go straight on then take the first left into New Bridge Road and at the next roundabout take the third exit into Trinity Road to the ground which will be on the left after you crossed the bridge over the River Derwent.



Imps





12 minutes

2025/26

Train to **Workington Railway Station** then from the main entrance go out on to Falcon Street and then take a left into Church Street walk past the church the at the next junction turn left up New Bridge Street to the roundabout Workington Town RFLC club is on the left continue through the roundabout the ground is two hundred yards on the right

Admission

Adults £13 Over 65's/Students £9 Under 16's £4 Under 12 Free

Where to Drink

There is choice of three pubs on Bridge Street Henry's, Ship Inn and the Well good food and excellent staff



Division One East

This is level 4 of the Football Association Pyramid Promotion to Northern League Premier Division.

Ashington

Ground - Woodhorn Lane, Ashington, NE63 9FW Telephone: 01670 811991 Football League Member: 1921 – 29 Founded: 1883 Ground Capacity: 2,000 (130 Seated) Nickname: The Colliers Shirt Sponsors: Linx Precast Kit Manufacturer: MF Sport/ Kappa First Kit: Black and White Shirts Black Shorts and Black and White Socks Away Kit: Red Shirts White Shorts and White Socks Programme: £2



Driving Directions



Take the A1 to Seaton Burn Junction 80 and then follow the slip roads and join the A19 and at the next roundabout take the second exit, at the next take the second exit and join the A189 and at the Seaton roundabout take the third exit follow the A189 to Ashington.

At the Woodhorn Roundabout take the first exit and go straight on at the next onto the A197 and at eh next roundabout takes the first exit into Woodhorn Lane and the ground is on the left.





Take the train to **Ashington Railway Station** from **Newcastle Central Railway Station** trains for 15.00 kick off are at 13.20 and 13.58 and 16.59 or 17.30 back on Saturdays from the station or 18.13 from Newcastle for evening matches and 22.16 back.

From the station walk up to Kenilworth Road and turn right and then take a right into Station Road and walk down to Ashington Bus Station and take the **Arriva North East 1/X21/X20 bus** to the Hospital cross the road and take a right and the ground entrance is on the left.



From the north train to **Manors Railway Station** and cross the bridge and take the train to **Ashington Railway Station** see above timetable.

Admission Price

Adult: £10.00, Concessions £6.00 Under 16s: £4.00 Under 12 Free

Bishop Auckland

Ground - Heritage Park, Stadium Way, Bishop Auckland, DL14 9AE Telephone: 01388 604605 Founded: 1886 (Auckland Town) Ground Capacity: 3,000 (500 Seated) Nickname: The two blues Ground Capacity: 1,900 (500 Seated) Ground Opened: 2008 Shirt Sponsors: Teescraft Kit Manufacturer: O Neil First Kit: Navy Blue Shirts, Sky Blue Shorts and Dark & Light Blue Socks Away Kit: White Shirts White Shorts White Socks Website: www. bishopaucklandfc.com Programme: £2

Driving to the Ground

North

Take the A1 to Junction 61 then take the A177/A688 exit to Spennymoor/ Bishop Auckland/ Peterlee then at the roundabout take the third exit on the A688 and then at the next roundabout take the second exit too continue on the A688 and go through the next 8 roundabouts as well as Spennymoor and then at the ninth roundabout take the first exit and at the second roundabout and the stadium is located 500 yards on your left just past KFC.





Take the A1 to junction 58 and take the first exit onto A68 going towards West Auckland then at the second roundabout just before West Auckland takes the third exit onto the A688 and then at the second roundabout take the first exit and the stadium is located 500 yards on your left just past KFC.



Train to **Bishop Auckland Railway Station** and from just outside the stations then take the **Arriva in the North 1 busses** to the March Hare Pub turn right at the roundabout and the stadium is located 500 yards on your left.

Admission Price

Adult: £10.00, Concessions £6.00 Under 16s: £4.00 Under 12 Free

Blyth Spartans

Ground - Croft Park Plessey Road, Blyth NE24 3JE Telephone: 01670 352373 Nickname: The Green Army or Spartans Founded: 1899 Ground Capacity: 4,500 (556 Seated) Pitch Size: 110 x 78 yards Shirt Sponsors: Texo Kit Manufacturer: Errea First Kit: Green and White Vertical Stripes Shirts Green Shorts Green Socks Away Kit: Yellow & Red shirts Red shorts Yellow socks Website: www.Blythspartans.com Programme: £3



Driving to the Ground

North



Take the A1 to just past Burgham Golf Club then take a left for Chevington Moor and at Moor crossroads take a right for Morpeth (B1337) and go through Widdington and at the roundabout take the second exit on to the A1068.



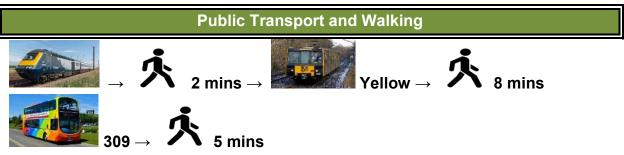
Then at the next roundabout take the first exit onto the A189 and at the next roundabout take the second exit and go straight on at the next two roundabouts and just after crossing the river Blyth take the exit for A193 Blyth and Bedlington and at the roundabout take the first exit onto Cowpen Road and follow the road past Asda and the retail park to Broadway Roundabout there take the second exit and go straight on at the next roundabout take the first exit onto Plessey Road and the ground is on the left up the lane just before Ginos bar.



Take the A1 and take the sign for (signs for Darlington/ Newcastle/ Airport) Slight right onto A194 (M) (signs for South Shields) At the roundabout, take the second exit onto Leam Lane/A194 and at the second roundabout take the second exit onto the A19 ramp to Morpeth/Tyne Tunnel merge onto the A19.


Go through the Tyne Tunnel, take the A19 Signposted Morpeth, and then at second roundabout take the A189 Signposted Ashington. Then after 6 $\frac{1}{2}$ mile at the roundabout, take the fifth exit onto A189.

Take the exit toward A192/ Seaton/ Delaval/ Cramlington then merge onto the A1061, at first roundabout follow signs A1061 to Blyth. Go straight across next two roundabouts following Town Centre/ South Beach then at next roundabout turn left onto Rotary Way go straight across next roundabout, and at the next turn right into Plessey Road and the ground is situated on your left with entrance to the ground at the bus stop just before Gino fish and chip shop and its street parking in the area.



Train to **Newcastle Central Railway Station** then take the metro to the City Centre **Whitley Bay Metro Station** then walk out and turn left and follow the road up Victoria Terrace and at the crossroads turn left passing the fire station pub and then take a right into York Road at the second bus stop outside Iceland take the **Go North East 309 bus** to Blyth get off Rotary Road North End/Plessey Road then at the next roundabout take a left into Plessey Road and walk up to Ginos and then take the lane to the ground.

2025/26



Admission

Adult: £10.00, Concessions £6.00 Under 16s: £4.00 Under 12 Free

Where to Drink

The Social Club at the ground itself welcomes away fans and is a great place to meet up before and after the game. Close by is the Masons Arms on Plessey Road and shows live sports on TV.

Further afield in the town centre, only 10-15 minutes' walk away is the more discerning drinker. The Wallaw on Union Street or try Oliver's in Bridge Street is also worth a visit and also offers real ale along with The Commissioners Quay Hotel down at the quay nice place to have a pint.

Blyth Town

Ground: Gateway Park, South Sandringham Drive, Blyth, NE24 3PW Telephone: 07939391459 Founded: 1995 Ground Capacity: 1,500 (120 Seated) Nickname: Townies Pitch Size: 110 x 78 yards Shirt Sponsors: Gateway Accountancy Kit Manufacturer: Nike First Kit: Blue and White Vertical Stripes Shirts White Shorts White Socks Away Kit: Green shirts Green shorts Green socks Website: www.Blythtown.com Programme: £3



Driving Directions



Take the A1 to junction 80 and at the roundabout first exit from the north and third from the south and at the next roundabout take the first exit onto the A189 then take the exit for the A1061 and at the roundabout take the third exit and go straight on at the next three roundabouts and then before the fourth roundabout take a left into south Sandringham lane and the ground is on the left.





Take the Train to **Cramlington Railway Station**, walk up to Station Road there take a left, at the roundabout take a left into Newlyn Drive, then take the **Arriva North East X8** bus to South Sandringham Lane walk back turn right and cross the road to the ground.

2025/26

Admission Price

Adult: £10.00, Concessions £6.00 Under 16s: £4.00 Under 12 Free

Bradford Park Avenue

Ground - Horsfall Stadium Cemetery Road Bradford BD6 2NG Telephone - 01274 604 578 Capacity: 5,000 (Seats 1,800) Team Nickname: Avenue or Parkies Year Ground Opened: 1931 (Bradford Sports Ground Bradford AAC) Pitch Size: 110 x 80 yards Football League Member: 1914 - 1970 Shirt Sponsors: James Mae Group Kit Manufacturer: Cappelli First Kit: White with green trim shirts White shorts White socks Away Kit: Yellow shirts Yellow shorts Yellow socks Website: www.bpafc.com Programme: £3.00



Ground Guide

There former ground beside Bradford Cricket commonly known as the Doll House was my first ground as part of the old 88 in 1962 they moved to the Horsfall Stadium in 1994 after wandering around Bradford and Bramley for a ground between 1970 and 1994.



The ground has a capacity of 5,000 with the main stand having seating for 1,250 with three uncovered grass ends at each end and has a good club shop and the running track keeping you a distance from the game

Driving Directions

North -

Take the M62 to junction 26. Join M606 leave at second junction. At the roundabout take 2nd exit (A6036 Signposted Halifax) and pass Odsal Stadium on the left hand side. At next roundabout take the 3rd exit (A6036 Halifax, Horsfall Stadium is signposted). After approximately one mile turn left down Cemetery Road immediately before the Kings Head Public House. Ground is 150 yards on the left.



Main Stand

National League System



Take the M1 to Junction 42 exit toward Manchester/Bradford/Airport merge onto the M62 and come off at junction 26 Join M606 leave at second junction. At the roundabout take 2nd exit (A6036 Signposted Halifax) and pass Odsal Stadium on the left-hand side. At next roundabout take the 3rd exit (A6036 Halifax, Horsfall Stadium is signposted). After approximately one mile turn left down Cemetery Road immediately before the Kings Head Public House. Ground is 150 yards on the left.



Train to **Bradford Interchange Railway Station** you should head for the coach/bus area and take the **First Bradford 633 bus** to Arkwright Street, then walk back around the corner turning left to Dick Lane and taking the **First in Halifax 508 bus** to Cemetery Road then turn left and the ground is on the left after 100 yards.



You can also take the train at **Leeds Railway Station** turn right and then turn left into Princess Square then first left into Wellington Road and then take second right into King Street walk up to the Hotel Bus Stop andtake the **First in Halifax 508 bus** to Cemetery Road then turn left and the ground is on the left after 100 yards.



The Cricket Ground 1968

2025/26

Admission

Adult: £10.00, Concessions £6.00 Under 16s: £4.00 Under 12 Free

Where to Drink

There are four pubs within five minutes' walk of the stadium. On Huddersfield Road there are the 'Drop Kick' and then the 'British Queen' pub and on Halifax Road there is the Northern & Kings Head pubs which all have Sky television and the club have also a social club on the ground which welcomes all fans.

Bridlington Town

Ground - Neil Hudgell Law Stadium, Queensgate, Bridlington, YO16 7LN Telephone: (01262) 606879 Nickname: The seasiders Founded: 1918 (Bridlington Central United) Ground Capacity: 3,000 (740 Seated) Ground Opened: 1918 Shirt Sponsors: Duracell Energy Kit Manufacturer: Cappelli First Kit: Red Shirts White Shorts and White Socks Away Kit: White Shirts White Shorts White Socks Programme: £2



Driving to the Ground



Take Junction 44 from the North and at the roundabout take the first exit onto the A64, from the south take the Sliproad onto the A64 at Junction 44 on the M1 (A1), after a few miles take the A166 for Bridlington, at the roundabout take the third exit on the A166, in Fridaythorpe take a left for Scarborough and Bridlington B1251, just before Skelmedere Primary School take a left onto the B1253 at the end of the road take a left onto the A165 and go straight on at the next two roundabouts, then take a left into North Back Lane, left into Kirkgate then right into Church Lane, then right into Church Green and follow the road left and at the end turn right into St Mary's Walk, at the end turn right onto Queensgate and the entrance to the ground is on the left after 100 yards.

Public Transport & Walking





Train to **Bridlington Railway Station** and walk up the Station Approach, left into Quay Road which becomes St John's Street, right into Queensgate and ground is on right after 11 minutes.



Admission Price

Adult: £10.00, Concessions £6.00 Under 16s: £4.00 Under 12 Free

Where to Drink

On the way to the ground there is the Telegraph Pub and the club have their own bar at the club which is worth taking in

Brighouse Town

Ground - Dual Seal Stadium, St Giles Road, Hove Edge, Brighouse, HD6 2PL Telephone – 01484 380088 Nickname: The Town Founded: 1963 Ground Capacity: 1,500 (100 Seated) Ground Opened: 1980 Shirt Sponsors: Quick Slide Windows, National Build Kit Manufacturer: Nike First Kit: Orange Shirts Black Shorts and Orange and Black Socks Away Kit: Blue Shirts White Shorts White Socks Programme: £2



Driving to the Ground

North West

Take the M6 to junction 36 then at the roundabout take the first exit onto the A65 at the next roundabout go straight on at the next take the third exit onto the A629 and go straight on at the next three roundabouts.

Then at the fourth roundabout take the first exit onto the A650 and at the fourth roundabout take the second exit onto the B6265 then first left onto the B6146 and go straight on at the next two roundabouts and at the third mini roundabout take the second exit to stay on the B6146 then take a right past the school onto Cottingley Moor Road and follow this road till Allenton there do a left right into Cotes Road then at Thornton crossroads continue straight on.

Continue down this road till you get to the Junction Inn Pub on your right there take a left into Carter Lane and take it down to Queensbury there at the junction take a left onto the A644 and follow the road into Brighouse there is a sign for the ground there take a left into Upper Green Lane then first left into Sprout House Lane the ground is on the right after 400 yards.



Take the M62 to Junction 25 then at the roundabout take the first exit onto the A644 continue straight on through two roundabouts and at the third take the third exit onto Halifax Road (A644) after about over a mile you will see the sign for the ground take a right then first left into Sprout House Lane and the ground is on the right after 400 yards.

North East & South East



Take the A1 and then follow in the right lane onto the M1 to junction 42 and exit onto the M62 and take it to Junction 26 and at the roundabout take the fourth exit at the roundabout then follow the directions from the West.



Take the M6 to Junction 12 then take the M60 to Junction 25 and follow the route from the West.





Train to **Halifax Railway Station** then walk up Horton Street then take first right into Square Road, at the end turn left into Northgate and walk up to the Bus Station and from Stance P take the **First Halifax, Calder Valley and Huddersfield 549 bus** to Henley Farm. Then walk back take the lane on the right which will take you to Spout House Lane there take a left and walk up the ground is on the right down the lane..

Admission

Adult: £10.00, Concessions £6.00 Under 16s: £4.00 Under 12 Free

National League System

Where to Drink

On Wakefield Road only three minutes from the ground The Centurion and the Volunteer Arms good food and drink and excellent staff



Ground - Belle Vue Park, Delves Lane, Consett, DH8 6LR Telephone :(01207) 503788 Nickname: The Steelmen Founded: 1899 Ground Capacity: 4,000 (250 Seated) Ground Opened: 1998 Shirt Sponsors: Premier Insurance Kit Manufacturer: Joma First Kit: Blue Shirts White Shorts and Red Socks Away Kit: Red Shirts Red Shorts Red Socks Website: consettfc.com Programme: £2



Public Transport



Take the A68 to Castleside and then take the A692 for Consett and at Morrisons roundabout take the third exit then straight on at the next and then third exit at the next and then first left for the ground and there is ample parking




From the North take the train to **Newcastle Central Railway Station** then walk 4 minutes to Neville Street and take the **Go North East X71 bus** to Sherburn Lane then third left into Ashdale Road straight through the roundabout into Delveswhen you come to parking area take the lane left up to the ground.









From the South take the train to **Durham Railway Station** and walk up to the Bus Station and from Stop B the take the **Go North East Bus Red Kite X15 bus** to Monsett Garage then walk back and take a left take the lane up to the ground.

Admission Price

Adult: £10.00, Concessions £6.00 Under 16s: £4.00 Under 12 Free

Dunston UTS

Ground - UTS Stadium, Wellington Road, Dunston, Gateshead, NE11 9JL Telephone :(0191) 493 2935 Nickname: The fed Founded: 1975 Ground Capacity: 2,500 (150 Seated) Ground Opened: 1977 Shirt Sponsors: UTS Engineering Kit Manufacturer: Avec First Kit: Blue and White Shirts Blue Shorts and White Socks Away Kit: Red Shirts Red Shorts Red Socks Programme: £2




2025/26

Driving to the Ground



Take the A1 to junction 70 and from the north take the first left and from the south take the first left at the end of the slip road onto Dunston Road and follow the road left this becomes Wellington road and the ground is on the left with parking on the right in the industrial estate.





5 minutes

Train to **Newcastle Central Railway Station** then walk down to the Metro and take it to **Gateshead Metro Stop** from their then take the **Go North East bus 49 bus** from stop F to St Omers Road turn right and walk straight down to the ground.

Admission Price

Adult: £10.00, Concessions £6.00 Under 16s: £4.00 Under 12 Free

Where to Drink

Drink in Newcastle or Gateshead plenty pubs too many to name.



Ground - The Welfare Ground off Upper Lane Emley HD8 9RE. **Telephone**: 01924 849392 **Nickname:** Pewits **Founded:** 2005 Ground Capacity: 2,000 (300 Seated) Ground Opened: 1903 (Emley FC) Shirt Sponsors: Solar Engineering Kit Manufacturer: Errea First Kit: Blue and Crimson Shirts Blue Shorts and White Socks Away Kit: Orange Shirts Black Shorts Orange Socks Programme: £2



Driving to the Ground

From M1 J38:



Travel on road signposted to Huddersfield through the village of Bretton to the first roundabout. Take first exit off this roundabout signposted Denby Dale. Then after approximately one mile turn right at road signposted Emley, and after 2 miles you will enter the village of Emley. Entrance to ground is opposite the church cross white bollard in front of Londis store and this has a narrow entrance.



Travel on road signposted toward Denby Dale. Travel for approximately 3 miles up hill to first roundabout. Take 2nd exit and follow directions as above.



Train to Wakefield Westgate Railway Station then turn right into Mulberry Way then right into Westgate and cross the road and at Stop C before the bridge take the Arriva Yorkshire 232 bus Emely Cross and a short walk to the ground on left.

2025/26

Admission Price

Adult: £10.00, Concessions £6.00 Under 16s: £4.00 Under 12 Free



Ground - Genix Healthcare Stadium Cedar Ridge Garforth Leeds West Yorkshire LS25 2PF Telephone - 0113 287 7145 Nickname: The Miners Founded: 1964 (Garforth Miners FC) Ground Capacity: 3,000 (200 Seated) Ground Opened: 1998 Shirt Sponsors: FA Security Kit Manufacturer: Errea First Kit: Blue and Yellow Shirts Blue Shorts and White Socks Away Kit: Yellow Shirts Black Shorts Yellow Socks Programme: £2



Driving to the Ground



Leave M62 at junction 29 to join the M1 (northbound). Leave the M1 at junction 47 and follow signs for Garforth (A642), turning left after 200 yards into Cedar Ridge housing development. Ground is at end of the lane.

Public Transport & Walking



Train to **Garforth Railway Station** turn right and walk up the Aberford Road. Keep on walking past East Garforth primary school at the roundabout go straight on (A642) on your right you will see new houses turn right up Cedar Ridge it become Bierlands Lane and the ground is in front of you.

Admission

Adult: £10.00, Concessions £6.00 Under 16s: £4.00 Under 12 Free

Grimsby Borough

Ground - The Bradley Football Development Centre Bradley Road, Grimsby DN37 0AG Telephone: 07890 318054 Capacity: 1,500 (250 Seated) Founded: 2003 Team Nickname: The Wilderness boys Shirt Sponsors: Blackrow, RR Seafoads Kit Manufacturer: Macron First Kit: Black & White Shirts Black Shorts and Black socks Away Kit: Navy-Blue Shirts Black Shorts Black Socks Website: www.grimbsbyboroughfc.com Programme: £2



Driving to the Ground



Take the M180/A180 then exit at the Great Coates Interchange for Healing/ Europac/ Great Coates. Travel back over motorway to first Roundabout. Take second exit and for Great Coates follow for two miles to Trawl Pub Roundabout. Take the first exit (Signposted Hospital/ Great Coates) follow for two miles to a main roundabout. Take second exit on to Little Coates Road and continue down this road through a mini roundabout to the next main roundabout then take the second exit and the ground is approximately 500 yards on the left.



Train to **Grimsby Town Railway Station** and walk four minutes to Bethlehem Street then either take from opposite St James Church the **Stagecoach Midlands 3 bus** to Brockelsby Road and entrance to ground is on right so cross the road and walk down the path to the ground.




Admission Price

Adult: £10.00, Concessions £6.00 Under 16s: £4.00 Under 12 Free

Hallam

Ground - Sandygate, Sandygate Road, Crosspool, Sheffield, S10 5SE **Telephone**: (0114) 230 9484 **Nickname:** The countrymen **Founded:** 1860 (2nd Oldest Non-league Club) Ground Capacity: 1,200 (200 Seated) Shirt Sponsors: Lawsons Property Kit Manufacturer: Surridge First Kit: Navy Blue Shirts White Shorts and White socks Away Kit: Yellow Shirts Black Shorts Black Socks Website: www.Hallamfc.com Programme: £2

The ground is the oldest continues used football ground since 1860 and has been there only home.







Take the Chester Road/A57 to Exchange Hairdresser in Hallam, then take a right from the west or left from the East its signed Lodge Moor on to Sandygate Road with the ground half mile on left opposite Plough Inn. Parking is in the streets of Sandygate as this road is double lined as there is very little parking at the ground



3 minutes

Train to **Sheffield Railway Station** then walk out of the main entrance then walk straight across the A61 at the lights and at the Howard Bar take a left to Paternoster Row Stop SS2 take the **First South Yorkshire 6 bus** to Glossop Road then take the **First South Yorkshire 51 bus** which passes ground on left and have a meal and a pint in the Plough Inn before the game





Admission Price

Adult: £10.00, Concessions £6.00 Under 16s: £4.00 Under 12 Free

Heaton Stannington

Ground – Grounsell Park, Newton Road High Heaton Newcastle upon Tyne NE7 7HP Telephone: 0191 2819230 Founded: 1910 Ground Capacity: 1,500 (170 Seated) Nickname: The Stan Shirt Sponsors: The Willow Chippy, Billy Bootleggers Kit Manufacturer: Avec

2025/26

First Kit: Black & White Shirts, Black Shorts and White socks Away Kit: Yellow Shirts Black Shorts Black Socks Website: www.Heatonstanningtonfc.com Programme: £2



Driving Directions



Take the A1 to the North Brunton Roundabout Junction 79 from the north second exit at the roundabout and from the south at the end of the slip road take a right and fourth exit onto the Great North Road and at Gosforth crossroads take the left filter and take a left into Church Road straight on at the first roundabout and third at en next roundabout into Freemans Road then straight on at the next roundabout and first exit at the next and the ground entrance is on the left after 20 yards.





Train to **Newcastle Railway Station** then walk over to Westgate outside the main entrance and take the **Stagecoach North East 38 Bus** for Freemans Hospital to Newton Road and its one minute to the ground.

Admission Price

Adult: £10.00, Concessions £6.00 Under 16s: £4.00 Under 12 Free

Lincoln United

Ground - Ashby Avenue Hartsholme Lincoln Lincolnshire LN6 0DY Telephone - 01522 690674 Nickname: The Amateurs, Whites Founded: 1938 Ground Capacity: 2,000 (200 Seated) Ground Opened: Pitch Size: 100 x 68 yards Shirt Sponsors: T R Weston & Son Ltd Kit Manufacturer: O'Neils First Kit: White Shirts White Shorts and White Socks Away Kit: Green & Black Shirts Green Shorts Green Socks Website: Thewhitesfc.com Programme: £2



Driving to the Ground



From the North West take the M6 to Junction to junction 30 onto the M61 toward Manchester/ Bolton/Leeds/Blackburn/M62/M65 then keep on the left follow signs for M60/M66/M62/Ring Road N/ Ring Road E/ Bury/Leeds and merge onto M62 and continue to Junction 32 on to the A1 till the exit for the A638/A57 exit toward Lincoln/East Markham/ Retford then at the roundabout, take the 2nd exit onto Cliff Gate/A57 and follow the road to Saxby roundabout then take the third exit onto the A46 and at the next roundabout take the second exit onto Lincoln Road and just over a mile as you come into Swanpool take a right into Ashby Avenue then third right into Keaby Close at the bend in the road there is a lane the ground is up the lane.



Take the A1 (M1) till the exit for the A638/A57 exit toward Lincoln/ East Markham/ Retford then follow the above directions.





From the A1 Take the A46 exit toward A17/Newark/ Sleaford/ Lincoln follow the A46 then at Syston roundabout take the first exit A46 and head for Newark on Trent just after Newark on Trent take the left hand lane (Signposted Lincoln/Gainsborough) A46 and go straight through the next five roundabouts at the sixth roundabout take the A57 which is the fourth exit at the roundabout onto Lincoln Road and just over a mile as you come into Swanpool take a right into Ashby Avenue then third right into Keaby Close at the bend in the road there is a lane the ground is up the lane.





Take the M5 and then merge on to the M42 (signs for M1/London/ M40/ Airport) then At junction 7A, exit onto M6 toward London/M1/Coventry then at junction 2, take the M69/A46 exit to M1 North/ Leicester/Coventry (E) keep left at the fork, follow signs for M69/M1(N) and merge onto M69, At junction 3, exit onto M1 toward Nottingham, then take the A46 exit toward Braunstone Frith/ Kirby Muxloe/ B5380 then keep right at the fork, follow signs for A46/Leicester North/Newark and merge onto A46 and follow the above directions.



Train to **Lincoln Railway Station** The walk up to the end of Station road then take a left into High Street and then at the end take a right into Tettercroft Street cross the road and outside Debenhams take the **Stagecoach in Lincolnshire 6 bus** to Jarvis Close then walk back at the bend in the road there is sign for the cricket club and football club on the right to the ground is up the top of the lane.

Adult: £10.00, Concessions £6.00 Under 16s: £4.00 Admission

Under 12 Free

Matlock Town

Ground - Causeway Lane Matlock Derbyshire DE4 3AR Telephone - 01629 583866 Capacity: 2,500 (500 Seated) Team Nickname: The Gladiators Founded: 1878 (Matlock AFC) Shirt Sponsors: Orderly Kit Manufacturer: Tag First Kit: Blue Shirts, White Shorts and Blue Socks Away Kit: White & Green Shirts, Green Shorts and Grey Socks Website: www.matlocktownfc.co.uk Programme: £2

Driving to the Ground

From the M1



Exit the M1 at junction 28, signposted to Alfreton, Derby (A38) and the Derbyshire Dales. At the roundabout, take the exit marked A38 Derby. Stay on the A38 then leave it at the junction signposted as A615 Matlock. Take the 3rd exit on the roundabout marked A615 Matlock. Then at the mini roundabout take a left onto the A615. After 6 ½ miles turn left and at the T-junction turn left after A615 enters Matlock. The Causeway Lane ground is on the right-hand side of the road, opposite the park, about 200 yards after passing Kwik-Fit on the left.





Coming north on the A6, pass through Matlock Bath and then enter Matlock on Dale Road then cross the bridge over the River Derwent in the middle of town and then turn right (3rd

exit) at the Crown Square roundabout. Matlock's Causeway Lane ground is on the left-hand side of the road, opposite the park, about 100 yards after passing the Ritz Cinema on the left.

From the A6 North

Coming south on the A6, pass through Bakewell and Darley Dale and then into Matlock. After passing the Bus Station and Somerfield's Supermarket on the left, go straight-on (second exit) at the Crown Square roundabout in the middle of town. Matlock's Causeway Lane ground is on the left-hand side of the road, opposite the park, about 100 yards after passing the Ritz Cinema on the left.



Public Transport and Walking



Train to **Matlock Railway Station** its 140 yards to the ground from the railway station just walk out on to the Causeway Lane and follow the road round over the railway bridge and the ground is on the left.

Admission

Adult: £10.00, Concessions £6.00 Under 16s: £4.00 Under 12 Free

Where to Drink

The Railway Bar beside the station as well as the clubs bar are the best for neutrals but you can also try Harveys, MOCA, Monks Bar, Remarkable Hare and Twenty Ten in Dale Road or the Crown Free House and The Tipsy Toad in Bakewell Road.

Newton Aycliffe

Ground – Moore Lane Park, Moore Lane, Newton Aycliffe, DL5 5AG Telephone: (01325) 312768 Founded: 1965 Ground Capacity: 2,000 (150 Seated) Nickname: Newtonians Shirt Sponsors: Orderly Kit Manufacturer: Tag First Kit: Blue Shirts, White Shorts and Blue Socks Away Kit: White & Red Shirts, Red Shorts and Red Socks Website: www.newtonaycliffefc.co.uk Programme: £2

Driving Directions



At Junction 60 A1 take the first exit from the south and the third exit from the north at the roundabout and first exit at the next roundabout onto the A167 and at the lights just after Oswald Park take a right into Central Venue and at the roundabout take the first exit into Shafto Way and then take a left for the Sports club into Crieghton Way and first right into Moore Lane and the ground is on the right after the cricket club.



Public Transport





12 minutes

Train to **Newton Aycliffe Railway Station** from the train station walk up for a few yards then turn right into Greenfield Way and walk down to the roundabout then turn left into Pease Way. Walk up to the mini roundabout and turn right down Emerson Way till the end of the road

Then it's a left into St Cuthbert's then a swift right into Grenville way for this for about 200 yards it becomes Shafto Way after the shops and the Oak Pub continue for another 100 yards then turn right into Greathead Crescent then after a hundred yards turn left into Gunn Lane which is between houses and walk up to the end and then turn left into Moore Lane the ground is on the right.



Admission Price

Adult: £10.00, Concessions £6.00 Under 16s: £4.00 Under 12 Free

North Ferriby

Ground - Grange Lane Church Road North Ferriby East Yorkshire HU14 3AA Telephone - 01482 634601 Capacity: 2,700 Team Nickname: The Villagers Year Ground Opened: 1934 Shirt Sponsors: Dransfield Kit Manufacturer: APX First Kit: White & Green Shirts, White Shorts and Blue Socks Away Kit: Red Shirts, Red Shorts and Red Socks Website: www.northferribyfc.co.uk Programme: £2

Ground Guide

2025/26

Mostly comprised of flat standing areas for spectators, on one side are the dugouts, with various club and social rooms behind them, and a small amount of covered terracing as pictured below. There is also uncovered hard standing running the length of this side, and at one end it is raised a few feet above pitch level, giving a nice elevated view of proceedings if the weather is fine. North Ferriby also have a small club shop, with a cupboard containing programmes and the like, and a table out the front selling the largest selection of pin badges from various other clubs



Opposite On the far side across from the entrance, is the structure pictured above and below, which covers the entire length of the pitch. It has stepped terracing at each end, and a couple of seated sections in the centre near the halfway line. It's impressively sized, with the only drawback being that the seating is all very low down, so any passing spectators tend to obscure your view of the pitch when they're walking past, no matter where you sit and both ends are small open standing areas.

Driving to the Ground

From the North West

At the end of the M62, continue onto the A63 towards Hull. Stay on the A63. Keep heading on towards Hull, then take the exit toward B1231/North Ferriby/ Melton at the roundabout, take the fourth exit and at the roundabout, take the first exit onto Melton Road.

Follow the High Street all the way around until you get past the Duke of Cumberland Pub. There is a crossroads just after the pub you need to turn right down Church Road. Follow the road down, past the Church and Library, and you will eventually come upon a sign for the ground on your left, just before the overhead rail bridge. It is usually best to find somewhere to park on Church Road, as the car park down Grange Lane fills up fast. From the top of Grange Lane, it is a short walk past the allotments to the ground.





Take the A1 then Take the A46 exit toward A17, at the roundabout, take the first exit onto A46, turn left to stay on A46, then go through seven roundabouts and at the eighth take the first exit onto A15 and go straight on at the next two roundabouts at the next roundabout, take the third exit onto the M180 ramp to Immingham Airport/ Grimsby and merge onto the M180 to Junction 5 take the A15/A18 exit to Hull/ Airport, then At the roundabout, take the second exit onto A15 over the Humber Bridge on the A15 North from Lincoln, although it does cost something like £1.50 each way for a car and for minibuses and £4.00 for coaches each way.

Once over the bridge turn left at the roundabout towards Leeds and the M62. Then take a left signposted North Ferriby. Follow this road down, past the Skoda garage and to the crossroads, where you turn left into Church Road, follow the road down, past the Church and Library, you will eventually come upon a sign for the ground on your left, just before the overhead rail bridge. It is usually best to find somewhere to park on Church Road, as the car park down Grange Lane fills up fast, from the top of Grange Lane, it is a short walk past the allotments to the ground.

Public Transport & Walking

12 minutes

The ground is to the north east of **Ferriby Railway Station**, so if you have travelled from Hull you will have to cross the footbridge over the tracks, from the other way just walk out of the station. Once out of the station, follow the first road on the right, you will come out on Church Road, walk up to the church then take a right into Grange Lane is only a couple of hundred yards down the road and to your right to the ground.

Adult: £10.00, Concessions £6.00 Admission

Under 16s: £4.00 Under 12 Free

Ossett United

Ground – Ingfield Prospect Road Ossett WF5 9HA Telephone 01924 280028 Nickname: United Founded: 2018 (Merger of Ossett Town (1936) and Ossett Albion (1944)) Ground Capacity: 1,950 (170 Seated) Ground Opened: 1957 Pitch Size: 100 x 68 yards Shirt Sponsors: RS Earth Kit Manufacturer: Patrick First Kit: Blue Shirts, Blue Shorts and Socks Away Kit: Red Shirts White Shorts and Socks Website: ossettunitedfc.com **Programme:** £2

Driving to the Ground

North

Leave M62 at junction 25 (Signposted Dewsbury), take 3rd exit onto A644. At Cooper Bridge roundabout take 1st exit onto A62 (Leeds) then at the Shell garage/3 Nuns pub lights branch right onto the A644 (Dewsbury). Follow the A644, pass the bus station and then at the Tjunction turn right onto the A638 (Wakefield, Leeds). Continue to follow signs for Ossett until you come to a roundabout where you take the 3rd exit onto the B6128 (Signposted Ossett). At the next roundabout take the 1st exit onto Dale Street then turn right at the junction into Prospect Road to ground. Parking is on a pay & display opposite the petrol station (80p for 4 hours).





Leave the M1 at junction 40 then follow the Wakefield signs and at roundabout take 3rd exit onto Wakefield Road and then bear left soon after onto B6129. Turn left to stay Dale Street and then turn left again onto Prospect Road to the ground.





minutes

Train to **Dewsbury Railway Station** and then walk 7 minutes by turning left out of the main station entrance up onto the main road then walk to the end turn right into fosters Hill to the Bus Station and at Stance 1 take the **Arriva in Yorkshire 126 bus** or from Stance 2 **Arriva in Yorkshire 268 bus** to Ossett Bus Station the ground is opposite the bus station.

Admission

Adult: £10.00, Concessions £6.00 Under 16s: £4.00 Under 12 Free

Pontefract Collieries

Ground - The Beechnut Lane Stadium Skinner Lane, Pontefract, WF8 4QE Telephone: (01977) 600818 Nickname: Colliers Founded: 1958 Ground Capacity: 1,300 (200 Seated) Ground Opened: 1959 Pitch Size: 100 x 68 yards Shirt Sponsors: Monkhill Kit Manufacturer: VX3 First Kit: All Blue Shirts Shorts and Black Socks Away Kit: Yellow Shirts Black Shorts Black Socks Website: potefractcollieriesfc.com Programme: £2

Driving to the Ground



Take the M62 to junction 32 and at the third exit on the roundabout go towards Pontefract. Go past Pontefract Tanshelf Rail Station over the bridge and just before the Renault Garage on the right take a left into Stuart Road and at the end turn left into Skinners Lane the ground is on the left just after the Railway Bridge with the entrance just at the bend in the road.



Public Transport/Walking





Train to **Pontefract Tanshelf Railway Station**, leave station on north side, up Station Approach, right into Beechnut Lane and walk down past the cricket ground to the ground. Also, there is Pontefract Monkhill, follow path across car park, down steps, turn right then right again after Railway pub. Follow path at side of railway line, under bridge at Skinner Lane and left along path at other side.

Adult: £10.00, Concessions £6.00 Under 16s: £4.00 Under 12 Free

Admission Price

Redcar Athletic

Ground - Green Lane Ground, Green Lane, Redcar TS10 3RW Telephone: 01642 756515 Founded: 1993 Ground Capacity: 1,500 (100 Seated) Nickname: Athletic Pitch Size: 100 x 70 yards Shirt Sponsors: C Tel Kit Manufacturer: Errea First Kit: All Red Shirts Shorts and White Socks Away Kit: Black Shirts Black Shorts Black Socks Website: redcarathleticfc.com Programme: £2



Driving Directions



Take the A19 and from the north take the first exit and from the south take the third exit at the roundabout taking the sign for A174 Whitby and at the Greystone roundabout take the third exit back on the A174, third at the next roundabout, straight on at the next roundabout, then first exit and the next and straight on at the next roundabout and at the Post Office take a right into Borough Road, at the end take a right onto the Coast Road then take the sign for the rugby and football club and the ground is on the left.



Public Transport





10 minutes

Train to **Redcar East Railway Station** then turn right out of the main entrance and walk to the top of the station approach then turn right and then right again into Lambourn Road then take the seventh Left into Beverley Road and walk up to the roundabout then take the first right and walk down to the ground which they share with the rugby club.

Admission Price

Adult: £10.00, Concessions £6.00 Under 16s: £4.00 Under 12 Free

Silsden

Ground - Keighley Park Keighley Road, Silsden, BD20 0EH Telephone: 01535 958850 Nickname: The Cobbydalers Founded: 1904 Ground Capacity: 1,000 (120 Seated) Pitch Size: 100 x 70 yards Shirt Sponsors: Regal Interiors Kit Manufacturer: Macron First Kit: All Red Shirts Shorts and Black Socks Away Kit: Black Shirts Black Shorts Black Socks Website: Silsdenfc.com Programme: £2

2025/26

Driving to the Ground



Take the A629 to Steeton Railway Roundabout from the North first exit and from the south third exit with the ground is on the left after the golf driving range on Keighley Road.



Public Transport



9 minutes

Train to **Steeton & Silsden Railway Station** come out on to Keighley Road walk over the bridge and walk down to the roundabout then walk straight on at the roundabout and over the river bridge the grounds is just over 100 yards down the road just at the bend it's on the left-hand side.

Admission Price

Adult: £10.00, Concessions £6.00 Under 16s: £4.00 Under 12 Free



Division One West

Promotion to the Premier Division.

Atherton Collieries

Ground - Alder Street, Atherton M46 9EY Telephone: 07968548056 Nickname: Colls Founded: 1916 Ground Capacity: 2,500 (200 Seated) Ground Opened: 1916 Pitch Size: 103 x 69 yards Shirt Sponsors: ORC Homes Kit Manufacturer: Kappa First Kit: Black & White Shirts Black Shorts and Black socks Away Kit: Green Shirts Green Shorts Green Socks Programme: £2

Driving to the Ground



Take the M61 to junction and from the south take the first exit and from the north take the third exit and at the next roundabout take the first exit on to the A6 and at the lights take a right onto Newbrook Road and continue down past the railway station and at the lights just before the church turn left onto High Street at the Concert Inn pub, and Alder Street is the second left and the ground is 60 yards on the right.



Public Transport





12 minutes

Train to **Atherton Railway Station**, approximately half a mile away. On exiting the station, carry straight on until the main road and cross it and turn right and then follow Bolton Road until Atherton Town Hall and then turn left at the Concert Inn pub with Alder Street is the second road along on the left and the ground is 60 yards on the right.

Admission Price

Adults £10 OAP's/Students £6 Under 16's £4 Under 11 with Adult Free

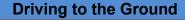
Where to Drink

The club has two function suites on the ground with the closest pub and a very nice on the walk from the local railway Station in Old Road is the Rope and Anchor and there is the Weavers Rest in Tydesley Road and the Weavers Rest at 8 Market Place all within 5 minutes of the ground.

AVRO

Ground – White Bank Road, Oldham, OL8 3JH Telephone: 07920779382 Founded: 1936 Capacity: 1,500 (150 Seated) Team Nickname: Wings Ground Opened: 1946 Shirt Sponsors: Vest Care Kit Manufacturer: EV2 **First Kit**: Blue & Black Shirts, Black Shorts and Black Socks **Away Kit**: Maroon Shirts, Sky Blue Shorts and Sky-Blue Socks **Programme:** £2





Take the M60 Junction 22 and from the North takea right at the end of the slip road and from the south keep in the left filter lane and take a left then first left into Hollins Road go straight on at the roundabout and just before the Texaco Petrol Station take a right into Oak Road and at the end of the road take a right then first left and the ground is on the left after 100 yards.



Train to **Rochdale Railway Station** and take the **Pink Line Tram** for East Didsbury to Oldham King Street then walk back to the cross and turn left into King Street and cross the road and the bus stop outside the off license take the **Stagecoach Manchester 76 or 76A busses** to Oak Road on Elm Road and then take the first left into White Edge Road and the ground is on the left.

Admission Price

Adult: £10.00, Concessions: £6.00, Under 16s: £1.00 Under 12 Free

~

Bootle

Ground - Delta Taxi Stadium Vestey Road, off Bridle Road, Bootle, L30 4UN Telephone: 0151 525 4796 or 07746 101186 Nickname: The Bucks Founded: 1953 (Langton FC) Ground Capacity: 2,000 (250 seated) Ground Opened: 2006 Shirt Sponsors: Bongo Bingo Kit Manufacturer: Joma First Kit: Blue Shirts Blue Shorts and Blue Socks Away Kit: Yellow Shirts Black Shorts and Black Socks Website: www.bootlefc.com Programme: £2

Driving to the Ground



Take the M6 to junction 26 and join the M58 and then join the A5036 and follow the signs for Bootle and the docks and at Dunnigs Bridge beside the Park Hotel then turn left into Park Lane and at the next lights turn right into Bridle Road and then third left into Vesty Road and the ground is at the bottom of the road.



Public Transport/Walking





16 minutes

Train to **Aintree Railway Station**; turn right at lights into Park Lane. Turn left at second set of lights into Bridle Road. After 200 yards turn left at lights into Vestey Estate, ground 200 yards up the road it's a 19 minutes' walk

Admission Price

Adult: £10.00,

Concessions £6.00 Under 16s: £4.00 Under 12 Free

Where to Drink

Try the Rocking Horse beside the station on the Omskirk Road it has good service and a very friendly staff.

Bury

Ground – Gigg Lane, Bury BL9 9HR Telephone: 0161 537 9253 Nickname: The Shakers Founded: 1885 (Merged with Bury AFC 2022) Ground Capacity: 3,500 (250 Seated) Ground Opened: 1885 Pitch Size: 112 x 73 yards Shirt Sponsors: Eyelevel Glasses Kit Manufacturer: Hope & Glory First Kit: White Shirts, Blue Shorts and socks Away Kit: All Red Shirts Shorts Socks Website: www.buryfc.co.uk Programme: £2.00

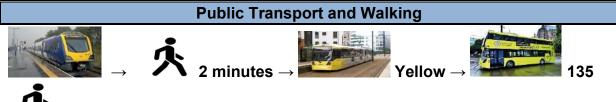


Driving to the Ground



Leave the M60 at junction 17 and at the roundabout take the first exit onto Bury New Road, three miles up the road there 1960 flats on the left and a white house on the right turn right up Gigg Lane and the ground is on the right with plenty of parking.





5 minutes

Train to **Manchester Piccadilly Railway Station** walk over to the tram and take the **Manchester Tram Yellow Line** for Bury and alight at Bess of the Barn Metrolink stop walk down the path and cross the road and at HH Smith bus stop on Old Bury Road take the **Bee Link 135 bus** to Gigg Lane then take a left and the ground is on the right after 50 yards

Admission

Adult: £10.00, Concessions: £4.00, Under 16s: £2.00 Child (Under 12): Free (accompanied by an adult)

Chasetown

Ground - The Scholars Ground Church Street Chasetown WS7 3QL Telephone - 01543 682222 Nickname: The Chase, The Scholars Founded: 1954 (Chasetown Terrace Old Scholars FC) Ground Capacity: 2,000 (200 Seated) Ground Opened: 1983 Shirt Sponsors: Crown Highways Kit Manufacturer: Luke 1977 First Kit: Blue & Black Shirts White Shorts and White socks Away Kit: All Red shirts shorts and socks **Programme:** £2

Driving to the Ground

North West & South


Take the M6 Toll Road Junction 6 and at the roundabout take the first exit onto the A5195 then at the next roundabout take the first exit onto Ogley Hay Road and after a few hundred yards at the next roundabout take the first exit onto Highfields Road and continue through the next roundabout and at the end of Church Street is the ground on the left just past the school.



Red C



Take Junction 28 from the A1 (M1) and take the third exit and the roundabout on the A38 then continue to the Little Eaton Roundabout there take the second exit and go through two roundabouts then keep in lane for the A5148 then at the next roundabout take the third exit and the next roundabout the first exit onto the Wall Bypass and at the third roundabout take the third exit the third exit onto the A5 and go straight on at the next two roundabouts and continue on into Hanley Hay Road then at the Uxbridge Arms roundabout take the second exit into Church Street and the ground is on the left just past the school





Y 9 minutes

Train to Lichfield City Railway Station and then walk to the Trent Valley Hotel and take the **Diamond X15 bus** to the bus station and opposite then from Stance takes the **National Express in the Midlands 8 bus** to the Clock Tower on Queens Street walk to the end turn right down to the Uxbridge Arms there turn right up church Street and the ground is on the left after about 400 yards.

Admission

Adult: £10.00, Concessions £6.00 Under 16s: £4.00 Under 12 Free

Where to Drink

The Uxbridge Arms pub on church street serves good food and there is a bar at the ground as well.

Clitheroe

Ground – Shawbridge, off Pendle Road Clitheroe Lancashire BB7 1LZ Telephone - 01200 444487 Nickname: The Blues Founded: 1877 (Clitheroe Central) Ground Capacity: 2,000 (200Seated) Ground Opened: 1925 Pitch Size: 112 x 70 yards Shirt Sponsors: Champ Kit Manufacturer: Hope & glory First Kit: Blue & White Shirts Blue Shorts and Blue Socks Away Kit: Red Shirts Black Shorts and Black Socks Website: clitherofc.com Programme: £2

Driving to the Ground



Leave the M6 at Junction 31 follow the signs for Clitheroe/ A59 from North and South then at the first roundabout after just over a mile take the A59 to Clitheroe the go straight on at five roundabouts then first left after the fifth into Pendle Road go straight on at the next roundabout then take second left after the roundabout and the ground is on the right and its Street parking.



Public Transport and Walking \rightarrow \checkmark 2 minutes \rightarrow $47 \rightarrow$ \checkmark 2 minutes

Train to **Clitheroe Railway Station** then come out of the station past Thwaites Station Bar and walk up King Street. Walk up the hill to end of the Road and the Victoria Pub cross the road and walk straight up King Lane at the top turn left into the Lower Gate and walk down until you get to the Dog & Partridge Pub. Turn left into the Wellgate and then at the bottom, and then turn right into Waterloo Street, then at the mini roundabout cross over the road and take a left then just past the Bridge pub take the lane to the ground.

Admission

Adult: £10.00, Concessions £6.00 Under 16s: £4.00 Under 12 Free

Where to Drink

Dog & Partridge Pub on the Wellgate its on the way to the ground or have a pint at the ground.

Congleton Town

Ground – Ivy Gardens off Crescent Road, Congleton, CW12 4DG Telephone: 01260 274460 Founded: 1901 Capacity: 1,500 (250 Seated) Team Nickname: The Bears Pitch Size: 110 x 75 yards Shirt Sponsors: Chris Ham Riding Estate Agents, Cleric Kit Manufacturer: Fused First Kit: Black, White & Yellow Shirts Shorts And Socks **Driving to the Ground**

Away Kit: Red Shirts Red Shorts Red Socks Programme: £2.00

From the South take junction take junction 17 and at the mini roundabout take the third exit on Congleton Road and from the North take the Junction 17 and take the first left onto Congleton Road and follow the road to Wallhill Roundabout take the second exit onto the A534.

At the next roundabout take the third exit onto West Street and then first left into Astbury Road then first left into Crescent Road and then first right into Ivy Road and the ground will be in front of you.







Train to **Congleton Railway Station** and turn left into Park Lane and walk it up to Y Junction and turn left into Lawton Street passed the shops down to the Church Walk on till the Snotty Fox pub then take the second on your right and follow the road on through the pedestrian precinct then second right into Booth Street then the Ground is at the top of road.

Public Transport

Admission Price

Adult: £10.00, Concessions £6.00 Under 16s: £4.00 Under 12 Free

Darlaston Town 1874

Ground - The Paycare Stadium, Hanover Court off Bentley Road North, Bentley, WS2 0EA Telephone –07794901594 Founded: 1874 Capacity: 2,000 (140 Seated) Team Nickname: Town Pitch Size: 110 x 75 yards Shirt Sponsors: Paycare, PRG Kit Manufacturer: TAG First Kit: Blue & White Shirts Blue Shorts and White Socks Away Kit: All Yellow Shirts Shorts Socks Programme: £2.00



Driving to the Ground

Leave the M6 at Junction 10 and then take the A454 towards Willenhall first exit from the south and third from the north, at the first junction take left and first exit at the next roundabout and straight on at the mini roundabout and then first right into Bentley Road North then take right into Hanover Court the entrance to the ground is at the bottom on the left.



Train to **Walsall Railway Station** walk four minutes over to the Saddlers Centre and from Stop S then take the **National Express West Midlands 529 bus** to Bentley Road North on Wolverhampton Road West walk back and turn right into Bentley Road North cross over the A454 and then take a left into Hannover Court and the ground is down at the bottom.



Admission

Adult: £10.00, Concessions £6.00 Under 16s: £4.00 Under 12 Free

Kidsgrove Athletic

Ground - The Seddon Stadium Hollinwood Close Hollinwood Road Kidsgrove ST7 1DH Telephone - 01782 782412 Nickname: The Grove Founded: 1952 Ground Capacity: 2,000 (200 Seated) Ground Opened: 1952 Shirt Sponsors: Intium Kit Manufacturer: Fused Sports First Kit: Blue Red & White Shirts White Shorts and Blue Socks Away Kit: All Mauve Shirts Shorts Socks Programme: £2

Driving to the Ground



Take the M6 Toll to Junction 15 Stoke-on-Trent/Newcastle-under-Lyme then at the roundabout take the second exit onto the A500 then after 8 mile take the turn off for the A34 Congleton/ Alsager/ Talke then at the roundabout take the fifth exit onto the A34 onto Newcastle Road and go through one roundabout. At the lights with the with the Caldwell Tavern in front of you to your right turn right onto Congleton Road then at the school turn right into St Saviours Street then then take the third into Mitchell Avenue, then take first left into Lower Ash Road and pass the fire station then first right into Hollinwood Close and the ground is on the left down the lane between the bungalow and the houses.





Take the M6 Toll road to Junction 16 and follow the signs for the A500 then at the roundabout take the first exit onto to Newcastle Road and follow the directions above.



Public Transport and Walking

× 21 minutes

Train to **Kidsgrove Railway station** with the station is approximately one mile from the ground. From the car park, walk up Meadows Road to the junction with the Avenue (post office on left, library on right). Turn right and follow this road passing the Job Centre on the right, St. Thomas' Church, and the Memorial Gardens, then round a sharp right bend. Continue along this road (First Avenue) and take the second left (Lower Ash Road). Hollinwood Road is the third left off here and the lane for the ground is between the long bungalow and houses on the left.

Admission

Adult: £10.00, Concessions: £5.00, Under 16s: £2.00 Child (Under 12): Free (accompanied by an adult)

Lower Breck

Ground – Anfield Sports and Community Centre, Walton Hall Avenue, Liverpool L4 9XP Telephone: 0151 263 6186 Founded: 2010 Capacity: 1,500 (120 Seated) Team Nickname: Breck Pitch Size: 110 x 75 yards Shirt Sponsors: Morningside Kit Manufacturer: Fused Sports First Kit: Red & Yellow Shirts Red Shorts and socks Away Kit: All Blue Shirts Shorts Socks Programme: £2.00

Driving to the Ground



Take the M62 and follow it to the Rocket and Kitchen there use the two right lanes and take it into Queens Drive, at the church lights take a right into Townsend Avenue and just before the elm Pub take a left and the ground is at the bottom.





Train to Edge Hill Railway Station then walk over to Stop A and take the **Stagecoach Merseyside 27 bus** to Abbey road and walk up to the Willow Bank pub there walk straight into Townshend Road and at the Elm Tree pub take a right and walk down to the ground.

2025/26



Admission Price

Adult: £10.00, Concessions £6.00 Under 16s: £4.00 Under 12 Free

Mossley

Ground - Seel Park Market Street Mossley Ashton Under Lyne OL5 0ES Telephone - 01457 832369 Nickname: The Lilywhites Founded: 1903 (Park Villa FC) Ground Capacity: 4,000 (200 Seated) Ground Opened: 1912 Shirt Sponsors: Total Rope Kit Manufacturer: Hope & Glory First Kit: White Shirts Black Shorts and White Socks Away Kit: All Yellow Shirts Shorts Socks Programme: £2

Driving to the Ground



Take the M60 to junction 23, left to follow the A635 towards Ashton-under-Lyne and at the Bt roundabout take the second exit into Lees Square and at the end turn left then right into Cricketers Lane and follow the road left into Arundel Street then follow the road right into Stamford street and then right into Market Street the entrance to the ground is on the left just after the road bends right beside the Hilland Laddie Pub and there is some parking at the back of the ground.





Train from **Manchester Piccadilly Railway Station** then walk over and take the tram on the **Blue Line** to Ashton Under Lyme Interchange then walk over and take the **Network Bee 350 bus** to Dean Street walk back and take the first right past the Fleece Inn Pub and down Wyre Street till you have the Highland Laddie pub in front of you and take the left path to the ground.



Admission

Adult: £10.00, Concessions: £6.00, Under 16s: £3.00 Child (Under 12): Free (accompanied by an adult) or £1

Where to Drink

The club bar or in the past was the Highland laddie but if your coming by public transport as above then the Fleece Inn in Stamford Street is on the way to the ground with good food and a good selection of beers.



Ground - The Weaver Stadium Fairfax Drive, Waterlode Nantwich CW5 5BS Telephone - 01270 621771 Capacity: 2,000 (300 Seated) Team Nickname: The Dabbers Founded: 1884 (Nantwich AFC) Shirt Sponsors: Everything Genetic Kit Manufacturer: FBT First Kit: Green Shirts White Shorts and Green Socks Away Kit: Yellow Shirts Yellow Shorts Yellow Socks Website: www.nantwichtownfc.com Programme: £2



Driving to the Ground



Travel down the M6 to Junction 18 and at the roundabout, take the 3rd exit onto the A54 exit to Northwich/ Chester/ Middlewich/ Winsford and go through one roundabout take a slight left in Middlewich taking the A530 Crewe/ Nantwich/ Leighton Hospital and go straight on at three roundabouts then at the lights after around ten mile take a left into Barony Road then after 300 yards just before the machinery warehouse take a left into Beam Street then follow it down through the centre of town till the lights then take a right into Waterlode and follow the road up for about 400 yards then take a right into Fairfax Avenue where there is plenty parking at the stadium.



Take the M6 to Junction 16 then at the roundabout, take the 2nd exit onto A500 exit to Nantwich/ Crewe at the fourth roundabout take the second exit onto Newcastle Road then at the next roundabout go straight on and follow the road down it changes from Hospital Road and at the mini roundabout just past The Hounds pub on your left take right into Station Road then at the mini roundabout take the second exit (Signposted Wrexham A51) onto Waterlode continue through the lights then 400 yards take a right to the ground



Public Transport and Walking



Trains to **Nantwich Railway Station** and it's just less than half mile to the ground, when you come out of the station walk down the lane to Wellington Street. There turn left and walk up to the mini roundabout and take the first left up Water Lode till you get to the light and Harrisons Bar and then on past the pub and at the pedestrian crossing cross over the road as there is no path on the right for part of the way, so use the path on the left, use the pedestrian crossing near to the ground and the ground is in front of you just of the main road.

Admission

Adults £10 OAP's/Students £6 Under 16's £2 Under 12 Free

Where to Drink

Apart from clubhouse there is the City Centre some beautiful old pubs like the Crown Hotel, Vine Pub and The Boot and Shoe on Hospital Street which are 11 minutes from the ground in the centre of town

Newcastle Town

Ground - Lyme Valley Stadium Buckmaster Avenue Newcastle-under-Lyme ST5 3BX Telephone - 01782 662351 Nickname: The Castle Founded: 1964 Ground Capacity: 4,000 (100 Seated) Ground Opened: 1965 (Football, 1900 Cycling) Shirt Sponsors: Red Industries, NPS Kit Manufacturer: Joma First Kit: All Blue Shirts Shorts and socks Away Kit: All Yellow Shirts Shorts Socks Programme: £2

Driving to the Ground



Take junction 15 of the M6 and take the signs for Stoke on Trent/A500 exit the A500 at the roundabout take the first exit for the A34 then at the lights take a left and head for Newcastle under Lyne then at the lights at the Quick Garage take a left into Clayton Lane and just past the cricket ground take a right into Buckmaster Avenue then use the lane to the rugby club down to the ground.



Gibbo



Train to **Stoke on Trent Railway Station** and from outside take the **First In Potteries 23 Bus** to Stone Road and Riverside Road cross the road and walk to the bus stop and take the **First Potteries 101 Knotty bus** to Newcastle Lane then walk back and take the first right and the ground will be in front of you.



Gibbo

Admission

Adult: £10.00, Concessions: £6.00, Under 16s: £1.00 Child (Under 12): Free (accompanied by an adult)

Where to Drink

The club bar is quite reasonable priced the closest pub is the Orange Tree on Clayton Lane with good food and drink.

Runcorn Linnets

Ground - Millbank Linnets Stadium Stockhalm Lane, Runcorn, WA7 6HP. Telephone: 07050 801733 Nickname: The Linnets or Yellows Founded: 2006 Ground Capacity: 1,600 (200 Seated) Ground Opened: 2010 Shirt Sponsors: Complete Security Services Kit Manufacturer: O'Neills First Kit: Green & Yellow Shirts Green Shorts and Yellow Socks Away Kit: All Purple Shirts Shorts Socks Programme: £2



Driving to the ground

Take the M56 to Junction 11 from north and south then take the first exit at the roundabout and take the A56 and go straight on at three roundabouts then take the first right at the church into Stockhalm Lane and the ground is on the right.





Train to **Runcorn East Railway Station** walk out and up the path and at the bus stop take the **Arriva in the North West 1 bus** to Orminston Block Academy and turn left and take the path through the woods and turn into Murdishaw Avenue the ground is on the left down the lane which is about 100 yards away.



Admission Price

Adult: £10.00, Concessions: £5.00, Under 16s: £1.00

Under 12 Free

Where to Drink

The club have their own bar with no bar near the ground.

Shifnal Town

Ground - Phoenix Park Coppice Green Lane Shifnal TF11 8PD Telephone: 01952 463667 Founded: 1964 Capacity: 2,500 (100 Seated) Team Nickname: Reds Pitch Size: 110 x 75 yards Shirt Sponsors: Kea Automation Kit Manufacturer: Stanno First Kit: Red & White Stripes Shirts, Red Shorts, Red Socks Away Kit: Black & Yellow Shirts Black Shorts Yellow Socks Programme: £2.00

Driving to the Ground



From the M54 rake junction 4 and first from the East and third from the West go straight on at the next roundabout and follow the road into Shifnal at the Cricket Ground Roundabout and take the second exit into Victoria Road and just before the railway bridge turn left into Aston Road the first right to stay on Aston Street travel up the road for 300 yards to the Gatehouse in front of you there take a left and first right into Coppice Green Lane the entrance to the ground is 300 yards on the left.



Public Transport/Walking



 \rightarrow 18 mins

From **Shifnal Railway Station** walk up Station Lane and take right onto Aston Road travel up the road for 300 yards to the Gatehouse in front of you there take a left and first right into Coppice Green Lane the entrance to the ground is 300 yards on the left.

Admission

Adult: £10.00, Concessions £6.00 Under 16s: £4.00 Under 12 Free



Ground – Aspray Arena Noose Lane Willenhall WV13 3BB Telephone 01902 219208 Founded: 1996 Capacity: 2,500 (200 Seated) Team Nickname: Curry Boys Ground Opened: 1996 Pitch Size: 102 x 69 yards Shirt Sponsors: Globe Property, Marc Darcy Menswear Kit Manufacturer: Fused Sports First Kit: Yellow Shirts, Blue Shorts and Socks Away Kit: All Red Shirts Shorts Socks Website: www.sportingkhalsa.com Programme: £2.00

Driving to the ground



Take junction 11 from North take second exit and from south take the fourth exit onto the A460 and continue to the Lichfield roundabout in New Invention then take the second exit onto Lichfield Road then take a left at the Broadway pub onto Broad Lane then take a left at the end of the road and at the roundabout take the second exit onto Noose Lane the ground is on the left with some parking.





Take the train to **Wolverhampton Railway Station** and then walk down Railway Drive and at the crossroads take a left and at the Bus Station from Stance F and take the **National Express in the Midlands 59 bus** to Chadwell School on Litchfield Road then walk back and do a left and first right and at the end of the lane turn right and walk up to the Police Station and take the **National Express in the Midlands 25 bus** to Fibbersley Bridge and walk down and take a right the ground is on the right after 200 yards.

Admission

Adult: £10.00, Concessions £6.00 Under 16s: £4.00 Under 12 Free

Stafford Rangers

Ground - Marston Road Stafford ST16 3UF Telephone: 01785 602430 Capacity: 4,000 (500 Seated) Team Nickname: The Rangers Founded: 1876 Shirt Sponsors: Stan Robinson Group Kit Manufacturer: harlequin First Kit: Black and White Shirts Black Shorts and White Socks Away Kit: Sky Blue Shirts Sky Blue Shorts and Sky-Blue Socks Website: www.staffordrangersfc.co.uk Programme: £2



The Groundhog

Driving to the Ground



Exit the M6 at junction 14, and take the first exit From the North and third Exit South follow the A34 (Stone) to next roundabout. Go straight over into Beaconside then third right into Common Road continue for about a one mile ahead and just past the VW Garage take a left into Astonfields Road with the ground on the right just past the Hyundai garage with parking around in the streets of the industrial estate





Train to Stafford Railway Station walk straight out and take the First Potteries 101 Knot bus to Northfield Village cross the road and take right into Co-operative Street and at the top

turn left into Marston road and at the end take a right into Astonfields Road and the ground is on the right.

Admission

Adult: £10.00, Concessions: £6.00, Under 16s: £2.00 Child (Under 12): Free

Where to Drink

The club has a nice bar on Astonfields Road there are many pubs in Stafford but walking to the ground on Manston Road is the Four Crosses, Joiners Arms and the closest to the grounds is the Kings Arms on Peel Terrace two minutes from the ground.

Stalybridge Celtic

Ground – Bower Fold, Mottram Road, Stalybridge SK15 2RT Telephone - 0161 338 2828 Capacity: 6,500 (Seats 1,200) Team Nickname: Celtic Year Ground Opened: 1906 Shirt Sponsors: Fedelis Kit Manufacturer: Matchwinner First Kit: Blue & White Halves Shirts Blue Shorts and Blue Socks Away Kit: Green & White Shirts, White Shorts and Green & White Socks

Programme: £2

Ground Guide

The ground has a capacity of 6,108 with the ground having seating for 1,200 in the two stands and has two covered enclosure and some open terracing round the ground which is enclosed by trees and the club has a good shop.



Driving Directions

South

Leave the M6 at junction 19 (Northwich) take the A556 exit to Manchester/Manchester Airport/ M56 at the roundabout at the end of the slip road take the third exit to join the A556 towards Altrincham. Stay on the A556 for 5 miles to a roundabout with the M56. Turn right at the roundabout take the 3rd exit onto the M56 ramp to Manchester/Manchester Airport onto the M56.



Stay on the M56 till junction 24 take the A57 exit to M67/ Manchester City Centre/ Denton/ Hyde/ Sheffield then at the roundabout take the 3rd exit onto M67 Stay on the M67 to the very end, Junction 4. At the roundabout turn left taking the first exit onto the A57 (Hyde Road), then after 1/2 a mile you will reach a set of traffic lights (signposted Stalybridge). Turn left onto B6174 (Stalybridge Road). Almost immediately, there is a mini roundabout. Turn first exit onto Roe Cross Road (A6018). Follow this road for 1 3/4 miles passing the Roe Cross Inn on the right and through the cutting (the road is now called Mottram Road). When you pass the Dog and Partridge on the right, Bower Fold is on the left opposite a sharp left turn next to the Hare and Hounds pub. If the car park is full, parking can be found on the streets on the right of Mottram Road.



Take the M6 to Junction 30 exit onto M61 toward Manchester/ Bolton/ Leeds/ Blackburn/ M62/ M65 then after about 21 miles follow signs for M60/ M66/ M62/ Ring Road North/ Ring Road East/ Bury/ Leeds and merge onto M60 then at junction 18, take the M60 exit to Oldham/ M67

At the roundabout, take the third exit onto the M60 ramp to Ring Road (E & S)/ Manchester/ Airport/ Oldham/ M67, at junction 23, exit onto Manchester Rd/ A635 go through one roundabout then take a slight left into Scotland Street then take a first right to stay on Scotland Street then Slight left onto Park Parade, continue to follow A635 and just past Stalybridge Station and the lights follow Stamford Street down the hill and over the railway bridge past the Stamford Arms and at the cross roads go straight on the entrance to the ground is on the right if car park is full then park opposite in the streets surrounding the ground

Public Transport



Trains to **Stalybridge Railway Station** are regular from these two stations, once in Stalybridge Station (there is a very good pub right on the platform) exit by the front entrance, from Stance F take the **Bee Network 237** bus to Early Bank and it's a 1-minute walk to Bower Fold

Admission

Adult: £10.00, Concessions £6.00 Under 16s: £4.00 Under 12 Free

Where to Drink

The Celtic have a very good social club Social club or you can get a pint at the railway station or a number around the area like the Crafty Pint and Bridge Beers in Melbourne Street, The Old Fleece in Market Street and the Society Rooms near the ground.

Trafford

Ground - Shawe View Pennybridge Lane Ulmerston Manchester M41 5DL Telephone - 0161 747 1727 Nickname: The North Founded: 1990 (North Trafford Fc) Ground Capacity: 2,500 (160 Seated) Ground Opened: 1990 Shirt Sponsors: Improveasy Kit Manufacturer: SK Kits First Kit: All White Shirts Shorts and Socks Away Kit: Yellow & Black Shirts Yellow Shorts Yellow & Black Socks Programme: £2



National League System

Driving to the Ground



From the M60 exit at Junction 10 (Trafford Centre) from the north take the third exit and from the south take the first exit and head towards Urmston B5214. Straight across two roundabouts then at the first lights turn right into Moorside Road, at next roundabout take second exit into Bowfell Road. At next lights turn left, then immediately right into Pennybridge Lane next to Bird-in-hand Pub, parking on left 100 yards.

Public Transport and Walking



12 minutes

Train to **Chassen Road Railway Station** it's only 100 yards from the ground trains from Warrington Central Rail Station. From the railway station come on to the station turn left walk to the end of the road at the cricket ground and turn left its 20 yards on your left if you miss the 13.59 you will have to take the train to Flixton.



Train to **Flixton Railway Station** you turn right onto Flixton Road and follow it past Flixton Park and at the lights take the road on the right go past the bird in the Hand pub and take the first right and the ground is three minutes on the left.



Admission

Adult: £10.00, Concessions £6.00 Under 16s: £4.00 Under 12 Free

Where to Drink

National League System

The club bar is a good place to stop of but there is also if coming from Chassen Railway Station there is the Roebuck on Church road and the Brew and chimp on Church Road 50 yards away from the roebuck or from Flixton Railway station is the Church bar on Church Road which is 100 yards from the station.

Vauxhall Motors

Ground - Rivacre Park, Rivacre Road Ellesmere Port CH66 1NJ Telephone: 0151 3272294 Founded: 1963 Capacity: 3,000 (350 Seated) Team Nickname: The Motormen Ground Opened: 1990 Shirt Sponsors: Vanupen Kit Manufacturer: Macron First Kit: Blue & White Shirts Blue Shorts and Blue Socks Away Kit: Yellow & Black Shirts Yellow Shorts Yellow & Black Socks Programme: £2

Ground Guide

The ground has a capacity of 3,000 with the ground having seating for 266 in the main stand and has one covered enclosure opposite the stand and some open terracing round the ground with the clubhouse at the Bowling End of the ground and the club has a good shop.



Driving Directions

North

Take the M6 to junction 26, take the M58 exit to Skelmersdale/ Southport At the roundabout, take the 1st exit onto A577 At the next roundabout, take the 2nd exit onto M58 heading to Liverpool/ Skelmersdale/ Southport and at the end of the M58 take a left into Dunnings Bridge

Road/ A59 after two miles at the lights take a right at Subway into Longmoor Lane/ Walton Vale/ A59 then at the second roundabout take the 3rd exit onto Mersey Tunnel/ Queensway Entrance/ A41 then Continue to follow Mersey Tunnel then Continue onto King's Square/ A41 Birkenhead and follow the A41 through three roundabouts in Eastham take a left onto the B5132 and go down Eastham Village Rd then turn left onto Rivacre Road the ground is on the right .





Leave M53 at junction 5 and take A41 towards North Wales. At first set of traffic lights (Hooton Crossroads) turn left into Hooton Green. At 'T' junction turn left into Hooton Lane. At next 'T' junction turn right into Rivacre Road. Ground is 200 yards on right.



Train to **Overpool Railway Station** follow on to the main road and turn left and book a taxi before you go and it will take you straight to the ground

Admission

Adults £10 Over 65's/Students £6 Under 16's £2 Under 12 Free

Programme

Drink at the club bar or the wheatsheaf next to Overpool Station.

Witton Albion

Ground - Wincham Park Chapel Street Wincham Northwich CW9 6DA **Telephone** - 01606 43008

Nickname: The Albion. The Albs Founded: 1887 Ground Capacity: 4,800 (600 Seated) Ground Opened: 1989 Shirt Sponsors: The Sock Shop Kit Manufacturer: Nuek First Kit: Red and White Shirts Black Shorts and Red and White Socks Away Kit: White Shirts White Shorts and White Socks Programme: £2



Driving to the Ground

From M6

Exit the M6 at junction 19, and follow the A556 towards Northwich for approximately 3 miles. Turn right onto the A559 towards Lostock Graham (just as the road becomes a dual carriageway). Turn right at the traffic lights immediately before the Slow and Easy pub. Turn left at the crossroads by the Black Greyhound for Northwich. Follow the road through the industrial estate turn left immediately then turn left immediately after crossing the canal bridge at the Carpet Warehouse (signposted) the ground is 100 yards down the lane on the right and you can see the Northwich Victoria Ground across the canal.



Exit the M56 at junction 10, and follow the A559 (Northwich Road) towards Northwich for approximately 6 miles. (N.B. there is a 30mph limit with speed cameras immediately after turning off the roundabout). Turn right at the crossroads by the Black Greyhound pub for Northwich (The Victoria Ground is Signposted). Follow the road through the industrial estate turn left immediately then turn left immediately after crossing the canal bridge at the Carpet Warehouse (signposted) the ground is 100 yards down the lane on the right and you can see the former Northwich Victoria Ground across the canal.



Public Transport and Walking







Train to **Northwich Railway Station** to the ground, you come out of the main station entrance walk past Tesco then turn left and walk up to Harry Fish and Chips then turn right and walk up to the roundabout.

At the roundabout take the second left past National tyres garage and walk straight on over the river bridge in New Warrington Road walk up to Wincham Chapel House then turn right (it's the first White house on the road) into Chapel Street and when you get to Carpet Warehouse turn down the lane the ground is at the bottom its only 200 yards from

Admission

Adults £10 Over 65's/Students £6 Under 16's £3 Under 12 Free

Where to Drink

The ground has a very nice bar but have a drink in Northwich either at the Green Dragon in Witton Street or the Clocktower on Warrington Road as these are on the way to the ground but in the centre of Northwich there is another 20 pubs to choose from.

Wythenshawe

Town

Ground – Ericstan Stadium, Timpson Road, Manchester M23 9LL

Telephone: 0161 998 5076 Founded: 1946 (North Withington Amateur FC) Capacity: 1,500 (120 Seated) Team Nickname: Fox's Pitch Size: 110 x 75 yards Shirt Sponsors: Cardinal Global Exchange Kit Manufacturer: Adidas First Kit: Blue & White Shirts White Shorts and Socks Away Kit: Black and Red Shirts Black Shorts and Socks Programme: £2.00

Driving to the Ground



Take junction 5 from North and south from the north at the roundabout take the third exit from the south take the first left onto the A56 Parkway then take the exit for Sharston A560 and at the end of the slip way take the third exit at the roundabout then at the lights just before Lidel take a left and then take a right before Tesco into Timpson and the ground is on the right at the end of the road





Train to **Manchester Oxford Railway Station** walk out and at Sainsbury take a left onto Oxford Road and walk up to the central Library take a right and walk up to St Peters Square from Stance A then take the **Navy Line Metro tram** to Baguley Metro Station then turn right walk down to Tesco and cross the road and take a left into Timpson Road the ground is on the left past the petrol station at the top the road.

Admission Price

Adult: £10.00, Concessions £6.00 Under 16s: £4.00 Under 12 Free



Division One Midlands

This is level 4 of the Football Association Pyramid Promotion to Northern League Premier Division or Southern League Central Premier division.

AFC Rushden & Diamonds

Ground - Hayden Road Rushden NN10 0HZ Telephone: 01933 410036 Founded: 2011 Capacity: 1,800 (350 Seated) Team Nickname: The Diamonds Year Ground Opened: 1922 (Rushden Town FC) Pitch Size: 110 x 72 yards Shirt Sponsors: Cardinal Global Exchange Kit Manufacturer: Adidas First Kit: White Shirts with Blue Shorts, Blue Socks Away Kit: Grey & Green Shirt, Green Shorts, Grey Shorts Programme: £2.00



Driving Directions



North

Take the M6 and then join the A14 then exit the A14 at Junction 14 for Bedford and Kettering and at the roundabout take the third exit and at the next take the first onto the A6 then go straight on at the next seven roundabouts at the eight take the third exit onto Newton Road and then take the first right after Newton Road School on the right (if you pas lidel you have missed it) and the ground is on the left after 100 yards.





South

Take the M1 to junction 13 and at the first roundabout take the second exit and second exit at the next onto the A421 and then keep on the left lane and join the A428/A6 then at eh lights take a left onto the A428 Branston Way then go straight on at the next two roundabouts then at the third take the first exit then go straight on at the next then take the second exit at the next roundabout on the A4280.

Continue on this road and at the next exit join the A6 Great Ouse Way then second exit at the next roundabout then straight on at the next and then first exit at the next roundabout onto the A6. Then go straight on at the next roundabout then first exit at the next onto Newton Road

and then take the first right after Newton Road School on the right (if you pas lidel you have missed it) and the ground is on the left after 100 yards.



N 10 minutes

Train to **Northampton Railway Station** then walk up to the end of the Station Approach and turn left into Black Lion Road then take the lane in Mare Lane and walk straight on past the Black Lion pub and across the Horse Market till you get to the Travelodge then turn left into College Street then turn right over to Northgate Bus Station Bay 13 and take the **Stagecoach in the Midlands X4 bus** to Church Street Interchange Platform A take the **Stagecoach in the Midlands X47 bus** to the Salvation Army Citadel in Rushden then walk up Church Street which becomes Newton Road and take the first Left into Cromwell Street after Newton Garage and carry on it becomes Hayden Road at the Dog & Duck pub take a right and the ground is on the left.

Admission Price

Adult: £10.00, Concessions £6.00 Under 16s: £4.00 Under 12 Free

Where to Drink

The Rushden Athletics club on Newton Road going food and drinks or you can continue past Lidel to the corner of Newton Road and the High Street at the Wheatsheaf or there is the Rose & Crown at 73 the High Street all have outdoor areas.

Anstey Nomads

Ground – Cropston Park, Cropston Road, Anstey LE7 7BP Telephone 0116 236 4868 Founded: 1947 Capacity: 2,500 (200 Seated) Team Nickname: Nomads Pitch Size: 110 x 75 yards Shirt Sponsors: Potters Carpets & Beds Kit Manufacturer: Nike First Kit: Red Shirts, White Shorts and socks Away Kit: All White Shirts Shorts Socks Programme: £2.00

Driving to the Ground



Take the M1 to junction 22 from the South at the roundabout take the third exit from the North take the first exit and then take the A50 and straight on at the next two roundabouts and just before the lights at the roundabout take a left onto Anstey Lane and at the end take a right into Bradgate Road and at the roundabout go straight at the roundabout into Cropston Road and the ground is on the right





2 minutes

Train to **Nottingham Railway Station** then walk out to Stop S3, then take the **Kinch 9 bus** to Aumberry Gap in Loughborough and then take the **Centrebus 154 bus** to the football ground and one minute to the ground.

Admission Price

Adult: £10.00, Concessions £6.00 Under 16s: £4.00 Under 12 Free

Basford United

Ground - Mill Street Playing Field, Greenwich Avenue, Basford, NG6 0LE **Telephone**: 07791 704882 **Nickname:** Community or Lions **Founded:** 1900

Ground Capacity: 3,500 (200 Seated) Ground Opened: 1990 Pitch Size: 102 x 70 yards Shirt Sponsors: Technical Gas Services Kit Manufacturer: Liberal Sport First Kit: Yellow Shirts Yellow Shorts and Yellow Socks Away Kit: Black & Royal Blue Shirts Black Shorts Black Socks Programme: £2



Driving to the Ground



Take the M1 to junction 26 Kimberley and from the South take the exit at the roundabout and from the North take the first exit and take the A610 and at the next roundabout fourth exit at Nuthall junction and then first exit at Cinderhill roundabout and at the next Baghall take the third exit onto Baghall Road and go straight on at the next two roundabouts and then take the second on the left into Greenwich Lane and the ground is in front of you after 50 yards.



From M1 Junction 26

Follow A610 to Nottingham for 1.3 miles, passing over one roundabout and turn left at the second roundabout onto Cinderhill Road following signpost to Bulwell. After a quarter of mile turn right into Bagnall Road, and a further half a mile turn left into Greenwich Avenue, the entrance to the ground is straight ahead.

From the north - A60



Entering Nottingham via the A60, turn right onto the B6004 Oxclose Lane (signposted to Basford). After 2.2 miles, pass over the level crossing and continue onto David Lane. After a quarter of a mile turn right onto Bagnall Road and a further quarter of a mile turn right into Greenwich Avenue, the entrance to the ground is straight ahead.



Entering Nottingham via the A52, continue along the Ring Road A6514 following signs to Mansfield for approximately two miles, until the junction with the A610 is reached. Turn left onto the A610 (signposted to M1). After 1,000 yards turn right onto Stockhill Lane (B6004) and then continue along Stockhill Lane for a third of a mile, turning left at the mini roundabout into Mill Street and then turning left into Bagnall Road. After a quarter of a mile turn right into Greenwich Avenue, the entrance to the ground is straight ahead.



Train to **Nottingham Railway Station** then leave the station following the signs to the tram stop and take the **NET tram** for Hucknall at Station Street and take it to the Highbury Vale Tram Stop then walk over to the path cross the River Leon and follow the path left, which will bring you out onto Greenwich Avenue and walk down to the ground which will be on the left after 100 yards.

Admission

Adult: £10.00, Concessions: £6.00, Under 16s: £3.00 Child (Under 12): Free (accompanied by an adult) or £1.00

Where to Drink

The club have good facilities at the ground if you get of a stop earlier then there is the Chatham Arms in Vernon Road and on Church Street near Basford tram stop is the Fox and Crown, The Mill on Bagnell Road and Old Pear Tree in Bullwell Lane.

Bedworth United

Ground - The Oval Coventry Road Bedworth Warwickshire CV12 8NN Main Telephone No: 02476 314752 Fax No: 02476 314752

Founded: 1895 (Bedworth Town) Capacity: 3,000 (400 Seated) Team Nickname: The Greenbacks Pitch Size: 100 x 68 yards Shirt Sponsors: Stuart Kit Manufacturer: Joma First Kit: Green & White Shirts, White Shorts and Socks Away Kit: All Yellow Shirts Shorts Socks Programme: £2



Driving to the Ground



At junction 3 of the M6, take the A444 exit to Bedworth/ Coventry (North)/ Nuneaton (first exit from the North Third exit from the South) then come the A444 and take a right into Newton Street (Signposted Bedworth Town Centre) then at the lights just before Tesco take a right into Park Road then at the bottom turn right onto Coventry Road and continue straight ground is on your right up the lane between the houses and Bedworth Conservative club





Public Transport & Walking

10 minutes

Train to **Bedworth Trent Valley Railway Station** this is ½ mile from the ground turn right out of the station head down Kings Road to the roundabout 100 yards away then go left into and then at the bottom of the road turn left into Coventry Road the ground is 50 yards up the road up the pathway between the houses.

Admission


Adult: £10.00, Concessions £6.00 Under 16s: £4.00 Under 12 Free

Programme

£2.00

Belper Town

Ground - Christchurch Meadow, Bridge Street Belper DE56 1BA Telephone - 01773 825549 Nickname: The Nailors Founded: 1883 Ground Capacity: 2,400 (500 Seated) Ground Opened: 1951 Shirt Sponsors: RAES Kit Manufacturer: Joma First Kit: Yellow Shirts Black Shorts and Black Socks Away Kit: White & Black Shirts White Shorts White Socks Website: www. belpertownfc.com Programme: £2



Driving to the Ground



Exit junction 28 onto A38 towards Derby. Turn off at A610 (Signposted Ripley/ Nottingham). Then at the 4th exit at roundabout going towards Ambergate, at the junction with A6 (Hurt Arms Hotel) turn left to Belper. The football ground is accessed via the lane by the side of the church on the righthand side just after the first set of traffic lights.

From South



Follow A6 north from Derby towards Matlock into Belper until junction with A517.Ground and facilities are accessed via the lane by the side of the church on the left hand side just before the first set of traffic lights.



Public Transport and Walking



Train to **Belper Railway Station** then come out of the railway station on to the main street A6 then turn right and walk down the road to the Y junction the ground is on the left down the lane this is a ten minutes' walk.

Admission

Adult: £10.00, Concessions £6.00 Under 16s: £4.00 Under 12 Free

Where to Drink

Around the town is the Nags Head 5 High Pavement, Belper, the Angel Micro pub 29 Market Place, Belper, DE56 1FZ, The Old Kings Head 1 Days Lane, Belper, DE56 1NP, Black Swan 44 Market Place Belper DE56 1FZ and Rifleman Arms which is near the ground at 72 Bridge Street, Belper, DE56 1AZ which is two minutes from the ground.

Boldmere St. Michaels

Ground – Trevor Brown Memorial Ground, Church Road, Sutton Coldfield B73 5RY Telephone - 0121-373-4435 Founded: 1883 Capacity: 2,500 (200 Seated) Team Nickname: Mikes Pitch Size: 110 x 75 yards Shirt Sponsors: Kembla Kit Manufacturer: Tag First Kit: Black & White Shirts, Black Shorts and Socks Away Kit: All Yellow Shirts Shorts Socks Website: www.themikesfc.co.uk Programme: £2.00



Driving to the Ground



Take the M6 to junction 5 and at the roundabout take the third exit at the roundabout and straight on at the next three roundabouts and one you have crossed the railway bridge on Chester Road and at the next lights take a right onto to Boldmere Road and at St Michaels Church turn left and the ground is on the right with some parking



Take the M6 to Junction 6 then keep left lane for A38 Birmingham and Litchfield and at the roundabout take the second exit and take the second exit at the next roundabout and at the next roundabout take the first exit for Boldmere and keep on the road till Chester Road crossroad go straight on at the lights and at St Michaels Church turn left and the ground is on the right with some parking



Public Transport and Walking

 \rightarrow 2 minutes

Take the train to **Chester Road Railway Station** then turn right and walk 500 yards then turn right into Church Road the ground is a few yards on the left



Main Stand

Admission

Adult: £10.00, Concessions £6.00 Under 16s: £4.00 Under 12 Free

Bourne Town

Ground – Abbey Lawn, Abbey Road Bourne PE10 9EN Telephone: 07709785273 Founded: 1883 Capacity: 2,000 (100 Seated) Team Nickname: Town Pitch Size: 110 x 75 yards Shirt Sponsors: JJ Mack Kit Manufacturer: Stanno First Kit: Crimson Shirts, Blue Shorts and Socks Away Kit: All Blue Shirts Shorts Socks Programme: £2.00



Driving to the Ground



Take the A1 to Coselworth and from the North take a left and join the A151 and from the South at the end of the slip road turn left and first exit at the roundabout and at the end take a right onto the A151 and go straight on at two roundabouts into West Street and at the crossroads go straight on into Abbey Road and the entrance to the ground is shared with the local cricket club just park on Abbey Road and walk down the path to the ground which is on the left.









 \rightarrow 4 mins

Train to **Peterborough Railway Station** then walk four minutes via the walkway up to Queensgate Shopping Centre Bus Station Stance 7 and then take the **Deliane 101 bus** to opposite the Town Hall in North Street then walk back cross the road and then take a left into

Abbey Road cross the road and the entrance to the ground is beside the Cricket ground walk past the Cricket pavilion to the ground.

Admission Price

Adult: £10.00, Concessions £6.00 Under 16s: £4.00 Under 12 Free

Carlton Town

Ground - Bill Stokeld Stadium Stoke Lane Gedling Nottingham NG4 2QS Telephone - 01159 403192 Nickname: The Millers Founded: 1904 Ground Capacity: 1,500 (160 Seated) Ground Opened: 1990 Shirt Sponsors: Lindsey, Lee Carrington Painting & Decorating Kit Manufacturer: EV2 First Kit: Yellow & Blue Shirts Blue Shorts and Blue Socks Away Kit: White Shirts Black Shorts White Socks Programme: £2



Driving to the Ground



Take the M1 to Junction 26 then take the signs for A610 Nottingham which is first exit from the North or third exit from the South then after a few hundred yards at the next roundabout take the second exit onto the A610 and go straight on at the next roundabout.

Then after two miles at the lights take the left filter onto Western Boulevard continue on this road for just over 2 miles then at the lights take a left onto the A60 (Signposted Mansfield) till

you get to the lights with Sherwood Lightning on you left take a right into Thackeray Lane and continue for just over three miles having gone through two roundabouts at the bottom of The Hill take a left into Burton Road at the lights at the Recreation Ground go under the bridge and take the third right into Stoke Lane with the ground on the left just after crossing the railway bridge







Public Transport and Walking

Train to **Carlton Railway Station** then take the steps on to the path that run beside the railway and then turn left and walk it down to the football fields cross the field and come out on Burton Road then cross the bridge and take the second right into Stoke Lane walk down the road over the railway then the ground is on the left its only 10 minutes this way.

10 minutes

Admission

Adult: £10.00, Concessions £6.00 Under 16s: £4.00 Under 12 Free

Coleshill Town

Ground – Pack Meadow, Packington Lane, Coleshill, B46 3JQ Telephone: 01675-463259 Nickname: the colemen Founded: 1875 Ground Capacity: 3,000 (250 Seated) Ground Opened: Pitch Size: 102 x 69 yards Undersoil Heating: No Shirt Sponsors: Golfstar Kit Manufacturer: Puma First Kit: White Shirts, Navy Blue Shorts and Socks Away Kit: All Red Shirts Shorts Socks **Programme**:





Driving to the Ground

Take the M6 to Junction 4 and its third exit on the roundabout from the South and first exit from the North and second exit at the next roundabout then get into the righthand lane for Coleshill and then take a right onto Coventry Road and just before the George and Dragon take a right into Pakington Lane with the ground 500 yards on the left.



Public Transport and Walking



Take the train **Coleshill Parkway Railway Station** and then cross the road and take the **National Express West Midlands X13 bus** to just past the George and Dragon pub on Hall

Walk and then walk up and take the first right and walk down Packington Lane the ground is 400 yards on the left

Admission

Adult: £10.00, Concessions £6.00 Under 16s: £4.00 Under 12 Free

Corby Town

Ground - Rockingham Triangle Stadium, Rockingham Road Corby NN17 2AE Telephone: 01536 406640 Capacity: 4,000 (550 Seated) Team Nickname: The Steelmen Founded: 1948 Pitch Size: 102 x 69 yards Shirt Sponsors: MR Industrial Services Kit Manufacturer: Nike First Kit: White Shirts, Black Shorts and Socks Away Kit: All Blue Shirts Shorts Socks Programme: £2.00



Ground Guide

The ground is in between the Rugby Club and the running track Steel Park has a capacity of 4,000 with the ground having seating for 550 in the main stand with two enclosures around the ground and opposite the main stand is the only end that is uncovered and has a good club shop and brand-new press box and has doubled in the last year.

Driving to the Ground



Take the A1 down till the sign to Take the B668 exit toward Oakham Keep left, at first roundabout take A6003 Oakham/ Uppingham stay on this road for approx. 7 miles (ignore signs for Corby to your right in route) straight over two roundabouts at second B.P. petrol station on right and at the next roundabout approx 1 mile ahead turn right onto A6116 for 300 yards entrance to Ground between Rugby Club and Rockingham Forest Hotel (Great Western).



Take the M25 junction 21, exit onto M1 toward Luton Airport then at junction 15, take the A45 exit to Northampton/Wellingborough take a slight left and then at the roundabout take the second exit and follow the signs for the A45 then at the lights follow the signs for A45 keep in the left two lanes after about five miles take the ramp to Little Billing/ Weston FaveII then at the roundabout take the first exit for Kettering/ West FaveII A43 At the roundabout, take the first exit onto the A14 ramp to Corby (A43) A6 then take the first exit of the A14 on to A43 to Corby then at the roundabout, take the third exit onto A43 then at the next take the first exit on to Rockingham Road go straight on at two roundabouts and at the next take second left and the ground is on the right between Rugby Club and Rockingham Forest Hotel (Great Western).



Public Transport & Walking



Train to Corby Railway Station then walk up to George Street and take a taxi to the ground

Admission

Adult: £10.00, Concessions £6.00 Under 16s: £4.00 Under 12 Free

Coventry Sphinx

Ground – Sphinx Drive, Off Siddeley Avenue, Coventry CV3 1WA Telephone: 02476-451361 Founded: 1946 Capacity: 1,500 (100 Seated) Team Nickname: The Sphinx Pitch Size: 102 x 69 yards Shirt Sponsors: Canhill Kit Manufacturer: Joma First Kit: White & Sky-Blue Shirts, Blue Shorts and Socks Away Kit: All Red Shirts Shorts Socks Programme: £2.00

Driving to the Ground

Take the M6 to Junction 3 from the north take the fourth exit or second from south at the roundabout onto the A444 go straight on at the next roundabout past the Ricoh Arena down Jimmy Hill Way and go straight on at four roundabouts and at the fifth take the first exit onto Binley Road and at Pattison College take a right into then take the second left into Bulls Head Lane and at the end turn right then second left along Sphinx Dive the ground is at the end.





Take the train to **Coventry Railway Station** then from Stop ER1 Take **National Express Coventry 12X bus** to Grove Street walk back to bus stop CU and take the **National Express Coventry 3 bus** to Stoke Green/Bulls Head Lane and walk back and turn right into Bulls Head Lane at the end turn right then second left along Sphinx Dive the ground is at the end.

```
Admission
```

Adult: £10.00, Concessions £6.00 Under 16s: £4.00 Under 12 Free

Hinkley Leicester Road

Ground - Leicester Road Hinckley LE10 3DR Telephone - 01455 840 088 Founded: 2011 (Leicester Road AFC) Capacity: 2,500 (300 Seated) Team Nickname: Road Ground Opened: 1996 (HInkley United FC) Pitch Size: 110 x 75 yards Shirt Sponsors: DPD Kit Manufacturer: Joma First Kit: Blue & Red Shirts, Blue Shorts and Socks Away Kit: Orange Shirts Black Shorts Black Socks Club Website – www.theknitters.co.uk Programme: £2.00

Ground Guide

The ground has a capacity of 4,329 with the ground having seating for 630 in the main stand and has three modern covered enclosures running rounds the ground and has a good club shop.

Driving Directions



Take the M 1 to Junction 21 then take M69 (Coventry) or M6 Junction 2 then take M69 (Leicester). M69 Junction 2, then take the A5 North. At the 3rd roundabout (Dodwells), take 2nd exit A47 Earl Shilton & Industrial Estates, follow A47 over three roundabouts and a set of traffic lights at the next roundabout take 3rd exit B4668 with the stadium is 100 yards on right.





Take the train to **Hinckley Railway Station** walk up the station approach then go straight on to Station Road, then at the cinema take the path into the bus station at Stop CA and then take the **Hinkley bus 2** or from Stop Ce take the **Hinkley bus 1** to the Carrs Hill and at its two minutes back up the road to the ground which is on the right.

Admission

Adult: £10.00, Concessions £6.00 Under 16s: £4.00 Under 12 Free



Ground - The City Ground Brownsfield Road off Eastern Avenue Lichfield WS13 6AY Telephone: 01543 258338 Founded: 2008 Capacity: 2,500 (100 Seated) Team Nickname: City Ground Opened: 1906 (Litchfield FC) Pitch Size: 110 x 75 yards Shirt Sponsors: Blue Brakes Kit Manufacturer: Joma First Kit: Royal Blue Shirts, Royal Blue Shorts, Royal Blue Socks Away Kit: All Orange Shirts Shorts Socks Programme: £2.00

Driving to the Ground



From the M42 Junction10, follow the signs for the A5 towards Brownhills, or Junction 9 and follow the A446 to Lichfield, then follow signs for A38 Lichfield/Derby. From the Swinfen Roundabout take third exit for the A38 north and then take next off A38 onto Cappers Lane. Follow A5192 through two roundabouts onto Eastern Avenue. The Ground is on the right at the top of the hill next to the Norgreen factory. From the M6 Junction 12, follow A5 towards Lichfield then A38 to Lichfield/ Derby, then follow as above.



Public Transport and Walking



Take the train to **Litchfield Trent Rail Station** walk up to the main road and take a left and at the roundabout take a right into Easton Avenue with the ground is on the right at the top of the hill next to the Norgreen factory.

Admission

Adult: £10.00, Concessions £6.00 Under 16s: £4.00 Under 12 Free

Long Eaton United

Ground - Grange Park, Stafford Road, Long Eaton, NG10 2EG **Telephone**: (0115) 973 5700 **Founded:** 1976

Capacity: 1,500 (100 Seated) Team Nickname: The Blues Pitch Size: 110 x 75 yards Shirt Sponsors: NTG Kit Manufacturer: Nike First Kit: Blue & Black Shirts, Black Shorts and Socks Away Kit: Red & Black Shirts Black Shorts and Socks Programme: £2.00

Driving to the ground



From the South take juction 24 on the M1 and take the second exit at the roundabout onto the Derby southern By pass A55 and take the fifth exit at the next roundabout onto the B6540 go straight on at the next roundabout then third exit at station roundabout onto Farm Fields Road then take the fourth exit at the next roundabout onto Main Street then first exit into new Tythe Road and at the end take a right into Station Road and take a right before Grange School (on your left) and the ground is down the botttom of the road on the left.



Main Stand



From the North take the M1 to junction 25 and at the roundabout take the second exit onto Bostock Lane and at the roundabout take the second exit onto Longmoor road and then take the first exit at the next roundabout onto Derby Road and go straight on at the Wilko roundabout and after 600 yards turn right inot Station Road and when you get to Grange School (on your left) and the ground is down the botttom of the road on the left.

Public Transport and Walking









2 minutes

2 minutes

Take the train to **Nottingham Rail Station** then take the **Trent Barton bus SKYLINK bus** from Nottingham (Broad Marsh Bus Station) to Long Eaton Nottingham Road at Station Road. Then take a left into Station Road and entrance to ground is at the lane just before 158 Station Road walk past the Bowling Club and the ground is on the left.









Take the train to **Long Eaton Railway Station** and Its left or right whatever platform you come of the walk down Tamworth Road and take the **Trent Barton SKYLINK bus** to Station Road and alight at the Long Eaton Motor Company walk back cross the road and turn left into Station Road and entrance to ground is at the lane just before 158 Station Road walk past the Bowling Club and the ground is on the left.

Admission

Adult: £10.00, Concessions £6.00 Under 16s: £4.00 Under 12 Free

Loughborough Students

Ground - Holywell Sports Complex, Holywell Park, Loughborough LE11 3QF Telephone - 01455 840 088 Founded: 1920 Capacity: 2,500 (300 Seated) Team Nickname: Students Ground Opened: 1990 Pitch Size: 110 x 75 yards Shirt Sponsors: Aldi Kit Manufacturer: Kukri First Kit: All Purple Shirts, Shorts and Socks Away Kit: All White Shirts Shorts Socks Programme: £2.00



Driving Directions

Leave junction 23 of the M1, taking the A512 Ashby Road to Loughborough. At the first roundabout, turn right into Holywell Way (signposted for Burleigh Court and Holywell Park). Once you've got your visitor badge from the gatehouse, go straight on at the next two roundabouts and enter the Holywell Park car park.





Take the train to **Loughborough Railway Station** and then bus service **Kinchbus Sprint bus** University Road at the Stem Lab Stop take a left and walk down to Holywell Park.

Admission

Adult: £10.00, Concessions £6.00 Under 16s: £4.00 Under 12 Free



Ground - Mickleover Sports Club Ground, Station Road Mickleover DE3 9FB Telephone - 01332 512826 Capacity: 1,500 (300 Seated) Team Nickname: The Sport Founded: 1949 Pitch Size: 100 x 68 yards Undersoil Heating: No Shirt Sponsors: PIB Home Insurance, Direct Financial Insurance Kit Manufacturer: TAG First Kit: Red and Black Shirts Black Shorts and Black Socks Away Kit: Marine Blue Shirts Black Shorts and Black Socks Programme: £2



Driving to the Ground



Take the A38 towards Derby from the M1 junction 28. When you reach Maketon Roundabout just outside Derby take the third exit onto the A52 head towards Ashbourne, follow this road for a mile or so and take the sign for Radbourne left into Radbourne Lane. The ground will be visible after a mile on the left and take first left into Station Road and then left into the large car park.





Take Junction 24A M1 then take the A50 to junction 4 and take the sign for Derby A38 and at the end of the exit take the third exit and head for Mickleover and at the Maketon Roundabout follow the above directions.

Public Transport and Walking

National League System







mins

Train to **Burton on Trent Railway Station** take a right out of the main entrance and walk up to Stop S1 take Trent Barton X38 bus to Rowditch then cross the road and from Pizza Hut take the **Trent Barton Mickleover bus** to East lane/Station road turn right and then and just walk up the lane to the ground.

Admission

Adult: £10.00, Concessions £6.00 Under 16s: £4.00 Under 12 Free

Where to Drink

There is the Nags Head, The Vine and Hole in the Wall on Uttoxeter Road, The Great Northern on Station Road and the Robin in Devonshire Drive plus the club's bar are all recommended for neutrals

Racing Club Warwick

Ground - Townsend Meadow Hampton Road Warwick CV34 6JP Telephone - 07926 188553 Founded: 1919 Capacity: 2,500 (200 Seated) Team Nickname: RC Ground Opened: 1919 Pitch Size: 110 x 75 yards Shirt Sponsors: Fantstic Floor Kit Manufacturer: Core 37 First Kit: Gold Shirts, Black Shorts and Socks Away Kit: All White Shirts Shorts Socks Programme: £2.00

Driving to the Ground



From the M40 Junction 15, (Signposted Warwick) and then at the roundabout with traffic lights take A429 to Warwick. Follow this road for 1/2 mile and you will come to houses on your left. Take the second turn on the left into Shakespeare Avenue and then follow to the T-junction. Turn right into Hampton Road and the entrance to ground is 50 yards on left.



Main Stand

Public Transport and Walking



Take the train to **Learnington Spa Railway Station** then walk out the main entrance and walk across the car park to the bus stop and take the Stagecoach Midlands X18 bus to Hampton Road cross the road turn left up Shakespeare Road up to the end turn right and the ground is on the left (its beside Warwick Racecourse)



Admission

Adult: £10.00, Concessions £6.00 Under 16s: £4.00 Under 12 Free

Rugby Borough

Ground: Kilsby Lane, Rugby CV21 4PN Telephone – 01788 568500 Nickname: The Gold Founded: 2017 Capacity: 1,000 (75 Seated) Pitch Size: 110 x 75 yards Shirt Sponsors: MKM Kit Manufacturer: Nike First Kit: Gold Shirts, Black Shorts and Socks Away Kit: All White Shirts Shorts Socks Website: www. Programme: £2.00

Driving to the Ground

Take Junction 18 on the M1 and from the north third exit and from the south first exit at the roundabout and first exit at the next roundabout and straight on at the next two roundabouts and as you enter Rugby take a left into Kilsby Lane and first right for the ground with plenty of parking.



Public Transport





5 minutes

Train to **Rugby Railway Station** walk out onto Abbey Road and take the **Stagecoach Midlands 4 bus** to Clifton Road and then walk down to Stop 0 and then take the **Stagecoach D1** bus to Kilesby Lane and cross the road take a right and then first right and the ground is at the bottom of the lane

Admission Price

Adult: £10.00, Concessions £6.00 Under 16s: £4.00 Under 12 Free

Shepshed Dynamos

Ground – The Dovecote, Buttonhole Lane Shepshed LE12 9DL Telephone: 01509 650992 Nickname: Dynamo Founded: 1994 Ground Capacity: 2,500 (500 Seated) Ground Opened: 1995 Pitch Size: 102 x 69 yards Shirt Sponsors: Primo IT Kit Manufacturer: Macron First Kit: White & Black Shirts, Black Shorts and Socks Away Kit: All Yellow Shirts Shorts Socks Programme: £3.00

Driving to the Ground



Take the M1 to Junction23 and its first exit from the south and third exit from the north onto the A512 then first right onto Leicester Road and at the Esso mini roundabout take first left into Kirkhill and at the next roundabout take the third exit into Queen Street and walk past St Botolphs Church into Church Gate and at the end passing the Black Swan pub go straight on and the ground is on the left.



Public Transport/Walking



minutes

Train to Long Eaton Railway Station and then leave the main entrance and turn right cross the road and walk down to the Bell Public House and get the Trent Barton SKYLINK bus to opposite Bull Ring on Kirkhill walk up the hill the hill into Queen Street and then just before the church take the first entrance into Church Side and follow the road to the crossroads beside the Black Swan pub then walk up the sharp hill to the ground

Admission

Adult: £10.00, Concessions £6.00 Under 16s: £4.00 Under 12 Free

St. Neots Town

Ground – Hunts Post Community Stadium Kester Way St Neots, PE19 6SL Telephone No: 01480 470 012 Founded: 1890 Capacity: 5,000 (250 Seated) Team Nickname: The Saints Pitch Size: 110 x 75 yards Shirt Sponsors: CPC Finance Kit Manufacturer: Acerbis First Kit: Blue Shirts, White Shorts And Socks Away Kit: All Red Shirts Shorts Socks Programme: £2.00





From the A1 Take the A428/B1428 exit toward (Signposted E. Socon/ St Neots/ Cambridge and at the roundabout, take the 2nd exit onto A428, Go through 1 roundabout. Then At the next roundabout, take the 1st exit onto Cambridge Road, then go through 1 roundabout, at the second roundabout, take the third exit onto Dramsell Rise and the ground is 300 yards on the left and the street changes to Kester Way.

Public Transport & Walking



~



Train to **St Neots Railway Station** turn left and at the end of the road turn left over the bridge to the ground.

Admission

Adults £10 OAP's/Students £6 Under 16's £2 Under 12 Free with Adult

Sutton Coldfield Town

Ground - Central Ground Coles Lane Sutton Coldfield Birmingham B72 1NL

Telephone - 0121 354 2997 Capacity: 2,000 (300 Seated) Team Nickname: The Royals Founded: 1879 Pitch Size: 102 x 69 yards Shirt Sponsors: Rotary Club Kit Manufacturer: Tag First Kit: Blue Shirts, White Shorts and Socks Away Kit: All Grey Shirts Shorts Socks Website: www. Programme: £2.00



Driving to the Ground



Take the M6 to Junction 6 then at the roundabout take first exit onto the A51127 (Signposted Sutton Coldfield) keep on this road till just before the Cottage Hospital take a right signposted Arts Theatre into at the Empire Theatre (on your right) into Holland Road then take first left down Coles Lane then ground is second on the left down the lane between the houses and its street parking or use the clubs parking area.



National League System

You can take the M6 toll road to T3 Junction then take the first exit at the roundabout onto the A38 and at the Basset Pole roundabout take the fourth exit onto the A458 then at the lights in Sutton Coldfield take a left onto Lichfield Road then at the mini roundabout take the first exit into Coleshill Road then take the second right into Upper Holland Road then take the third left into Coles Lane and the ground is on the left then take the second right between the houses next to Taylors and there is ample parking at the ground



Take the M1 to junction 28 and at the roundabout take the third exit onto the A38 and at the Little Eaton roundabout take the second exit go through two roundabouts then take the exit for M5 and at the roundabout take the first exit onto London Road (A38) and at the Basset Pole roundabout take the fourth exit onto the A458 then at the lights in Sutton Coldfield take a left onto Lichfield Road then at the mini roundabout take the first exit into Coleshill Road then take the second right into Upper Holland Road then take the third left into Coles Lane and the ground is on the left then take the second right between the houses next to Taylors and there is ample parking at the ground

South 5

th

Take Junction 5of the M6 and at the roundabout take the third exit onto the A452 and at the third roundabout take the third exit onto the B4148 then at Jones woods crossroads take a left into Wylde Green Road and just after crossing the railway bridge take a right into Coles Lane and follow the road up to Taylors (on your right) there turn left for the car park or you can park in the street.



110 \rightarrow **X** 2 minutes

Train to **Birmingham New Street** Railway Station just walk out of the railway station at the Cafe Rouge then turn right walk up Stephenson Street and go straight on into Corporation Street till you get to the Square Peg and at Stop BS6 take the **National Express West Midlands 902 904 or 905 or Arriva Midlands Sapphire 110 busses** these will drop you of in Duke Street. From there you walk back cross the road and take a left into Whiles Road then straight on into Coles Lane and it is the same route back going home.





The nearest station is **Sutton Coldfield Railway Station** and from the station you cross the footbridge and exit the station from the opposite platform. Then pass The Railway pub on Station Street and cross over at the lights- continue forwards before reaching the pedestrian zone on the High Street, turn right into Upper Holland Road and follow this to the end, cross over at the lights again, and take the second left which is Coles Lane. The entrance to the ground is 150-200 yards down the road on the left between the houses.

Admission

Adult: £10.00, Concessions: £6.00, Under 16s: £1.00 Child (Under 12): Free (accompanied by an adult)



Ground – Dog & Duck Ground, London Road Wellingborough, NN8 2DP Telephone: 01933441388 Founded: 1867 Capacity: 3,000 (250 Seated) Team Nickname: Doughboys Pitch Size: 110 x 75 yards Shirt Sponsors: Logistic People, GDF Roofing Kit Manufacturer: Joma First Kit: Yellow & Blue Shirts, Blue Shorts and Socks Away Kit: All Grey Shirts Shorts Socks Programme: £2.00



Driving to the Ground



Take the M1 to Junction 15 and from the North merge onto the A45 by doing a left at the light and from the south take a right at the lights onto the A45 and at the next roundabout take the third exit then take junction 14 for Wellingborough then second exit at the roundabout then

first exit at the next roundabout then at the Dog & Duck pub take a right the car park is shared with Wellingborough Whitworth.



X 10 minutes

Train to **Northampton Railway Station** then walk up to the end of the Station Approach and turn left into Black Lion Road then take the lane in Mare Lane and walk straight on past the Black Lion pub and across the Horse Market till you get to the Travelodge then turn left into College Street then turn right over to Northgate Bus Station Bay 13 and take the **Stagecoach in the Midlands X4 bus** to Church Street Interchange Platform A take the **Stagecoach in the Midlands X47 bus** to the Salvation Army Citadel in Rushden then walk up Church Street which becomes Newton Road and take the first Left into Cromwell Street after Newton Garage and carry on it becomes Hayden Road at the Dog & Duck pub take a right and the ground is in front of you beside Rushden & Diamonds and Rushden & Haden United FC.



Admission Price

Adult: £10.00, Concessions £6.00 Under 16s: £4.00 Under 12 Free